Chapter 2. Response to Comments on the Public Review Draft MND

This memo contains responses to the comments that the City of San Bernardino (Lead Agency) received on the Mitigated Negative Declaration (MND) for the Hardt and Brier Business Park Project during the public review period, which began November 1, 2023, and closed November 20, 2023 (SCH No. 2023100916). This document has been prepared in accordance with California Environmental Quality Act (CEQA) as amended (Public Resources Code Section 21000 et seq.) and the State CEQA Guidelines (Cal. Code Regs., tit. 14, § 15000 et seq.) and represents the independent judgment of the Lead Agency. This document and the circulated MND together comprise the Final MND.

The following public comment was submitted to the City of San Bernardino during the public review period:

- 1. Marven E. Norman, Community Member, Received November 20, 2023
- 2. Supporters Alliance for Environmental Responsibility (SAFER), Received December 13, 2023
- 3. Shawn Smallwood, Received December 13, 2023

The public comments and responses to comments are included in the public record and are available to the Lead Agency decision-makers for their review and consideration prior to making their decision. Pursuant to CEQA Statute Section 21155.2(b)(5), none of the comments provide substantial evidence that the Project will have significant environmental effects which would require preparation of an Environmental Impact Report. None of this new material indicates that the Project will result in a significant environmental impact or an increase in a less than significant impact previously disclosed in the Hardt and brier Business Park Project MND.

Although CEQA Statute Section 21155 does not require a Lead Agency to prepare written responses to comments received, the City of San Bernardino has elected to prepare the following written responses with the intent of conducting a comprehensive and meaningful evaluation of the proposed Project. The number designations in the responses are correlated to the bracketed and identified portions of each comment letter.

Comment Letter 1: Marven E. Norman, Community Member, dated November 20, 2023

From: Marven Norman <<u>inlandurbanist@gmail.com</u>> Sent: Monday, November 20, 2023 3:23 PM To: Mike Rosales <<u>Rosales Mi@sbcity.org</u>> Subject: Hardt & Brier Business Park project comments Caution - This email originated from outside the City - Verify that the Email display name and Email address are consistent. - Use caution when opening attachments. Hi Mike, 1.1 I have two comments about this project. The first is a concern about the compatibility with this development to the area given the zoning and presence of both BRT and rail service. It appears that potential conflict with existing City plans was not even studied in the MND which is concerning as this obviously is a massive step in the wrong direction based on what type of development we should be pursuing for that location. The second concerns is to ensure that the appropriate bike facilities per the Caltrans guidelines (or similar from FHWA or NACTO) are built. Thank you. Marven E. Norman Figure 9: Preferred Bikeway Type for Urban, Urban Core, Suburban and Rural Town Contexts 9k Separated Bike Lane 8k 1.2 or Shared Use Path VEHICLES PER DAY 7k 6k 5k **Bike Lane** (Buffer Pref.) 4k VOLUME 3k 2k Shared Lane or Bike Boulevard 1k 0 20 15 25 30 35 40 45 50 55 SPEED MILES PER HOUR Notes

> Chart assumes operating speeds are similar to posted speeds. If they differ, use operating speed rather than posted speed 2. Advisory bike lanes may be an option where traffic volume is -3K ADT.

	Target Motor Moto		toadway Cor	ntext	and the second second	Second Second	
Target Motor Vehicle Speed	Mot	or Vehicle me(ADT)	Motor Vehicl Lanes	e Key Operational Considerations	All Ages & Bicycle Fa		
Any			Acy	Any of the following: hig curbside activity, frequ- motor vehicle congesti- turning conflicts. ¹	ent buses,	icycle Lane	
< 10 mph	Less	relevant	Nocenterline	Pedestrians share then	oadway Shared Stre	et	
≤ 20 mph	× 1,0	00-2,000	+		r hour in		
-	× 50	0 - 1,500	crie-may	the peak direction at pe		levard	
	≤ 1,5 3,00	00- 0	Single lane		Convention Lane, or Pro	al or Buffered Bicycle tected Bicycle Lane	
≤ 25 mph	s 3.000 - 6.000		each directio or single lane	Low curbside activity, o	ar Lane	Buffered or Protected Bicycle	
i s an mph	Gree 6,00	iter than	Of 9-wity	congestion pressure			
	Any		Multiple lane per direction	5	Protected B	icycle Lane	
			Single lane each directio	n	Reduce Spe	icycle Lane, or ed	
Greater than 26 mph*	s 6,1	000	Multiple lane per direction	Low curbside activity, o congestion pressure	Protected B	icycle Lane, or ingle Lane & Reduce	
	Great 6.00	iterthan 10	Any	Any	Protected B or Bicycle Pr	icycle Lane, ath	
High-speed lim roadways, natu				High pedestrian volum	Bike Path w	ith Separate Walkway d Bicycle Lane	
or geographic e with limited co	dgeo	onditions	Any	Low pedestrian volume	Shared-Use Protected B		
				Attachment A			
		Caltro	ins Contex	tual Guidance for f	Preferred Bicycle	facilities**	
						ed Speed	
<i>urrounding Land-Use</i> : s & Suburban Main Stre		<2.5	00	15-20 Standard Shoulder or	25-30	35-45	>45
is a suburban main see	c s	10.000		Shared Lane	Shared Lane	Class II or Class IV	
		5,00	0-10,000	Class II or Class IV	Class II or Class IV	Charles Bil	Class IV
		>10,	000	Class IV	Class IV	Class IV	
reas (Developing Corrid	ors)	Id		15-20	25-30	35-45	> 45
		Z <2,5					
		199	0-5,000	Standar	rd Shoulder (may be	der (may be designated as a Class III facility):	
		5 >10					
		Des	0.00	15-20	25-30	35-45	>45
Rural Main Stre	rets	<2.5	00	Standard Shoulder or			
		2,50	0-5,000	Shared Lane	ch	Class II	diam'r a briter
Post an infanti Sere		5.00	0-10,000	Class II	Class II		Class I or IV
Pue al Triant Stre		ala.					

Response to Comment Letter 1: Marven E. Norman, Community Member, dated November 20, 2023

Response to Comment 1.1: This comment states that the commentor has concerns over the compatibility of the proposed Project with the surrounding land uses and BRT and rail service. The comment states that the proposed Project has the potential to conflict with existing City plans that were not analyzed within the MND. The comment ends by stating that this type of development is not the type of development that the City of San Bernardino should be pursuing.

The comment does not raise a specific issue with the adequacy of the MND or raise any CEQA issue, as it does not identify or call out any specific City plan the Project is in conflict with. The proposed Project is consistent with the site's existing land use designation of Commercial (CR-3) and zoning designations of Tri-City/Club (CR-3) and Transit Overlay District (TD). As shown in Table AES-1, page 46 of the MND, the Project is consistent with the CR-3 and TD development standards for the site.. As shown in Table 2-1, page 4 of the MND, surrounding land uses have the same General Plan designation and zoning designation as the existing site. Therefore, the proposed Project is compatible with surrounding land uses.

The commenter notes that the MND did not analyze Project consistency with City plans. However, the comment does not provide a list of City plans that the MND should have included. The MND included an analysis of Project consistency with the General Plan and policies, Regional Transportation Plan/Sustainable Communities Strategy, and the Municipal Code in Section 5.11, Land Use and Planning. The MND found that the Project is consistent with the aforementioned plans. Therefore, no further response is required or provided.

Response to Comment 1.2: This comment states that the commentor has concerns over ensuring that appropriate bike facilities, per Caltrans guidelines, are built.

This comment does not raise a specific issue with the adequacy of the MND or raise any other CEQA issue. The MND discusses alternative transportation in Section 5.17, *Transportation*, page 133 of the MND and states that the proposed Project would provide on-site bicycle parking and would not conflict with alternative transportation such as transit, bicycle, and pedestrian facilities. According to the Final San Bernardino Active Transportation Plan *Bicycle Network* map, Tippecanoe Avenue, east of the Project site, is a proposed Class Il bike lane and East Brier Drive is a proposed neighborhood street. No existing bicycle network is located near the Project site. The commentor also refers to Caltrans, NACTO, and FHWA guidelines for bike facilities; however, the provided guidelines are guidance tools and are not required of the proposed Project. According to the Caltrans Contextual Guidance for Bike Facilities Memorandum, attached to the comment letter, the contextual guidance chart does not replace engineering judgement or design standards and it should be used as a decision support tool for scoping active transportation facilities during the project planning phase and identifying corridor-level bicycle needs. The proposed Project is consistent with the required bicycle infrastructure from the City of San Bernardino and has incorporated the appropriate facilities into project plans. Therefore, no further response is required or provided.

Comment Letter 2: Supporters Alliance for Environmental Responsibility (SAFER), dated December 13, 2023



December 13, 2023

Via E-mail

Mary Lanier, Chairperson Sam Marrinan, Building and Safety Division Mina Bishara, Public Works Azzan Jabsheh, Public Works Robert Sepulveda, Public Works Robert Lindberg, Water Department Robert Castro, Water Department Gracie Johnson, Public Works Curtis Markloff, Fire Department Attn: Jennifer Meamber, Secretary Development and Environmental Review Committee City of San Bernardino 201 North E St. San Bernardino, CA 92401 Meamber_je@sbcity.org

Mike Rosales, Chairperson Community Development Department City of San Bernardino 201 North E St San Bernardino, CA 92401 rosales_mi@sbcity.org

Re: Comment on the Mitigated Negative Declaration (MND) for the Hardt and Brier Business Park Project (SCH No. 2023100916); Development and Environmental Review Committee December 13, 2023 Meeting Agenda Item No. 2

Dear Chairperson Lanier, Honorable Development and Environmental Review Committee Members, Ms. Meamber, and Mr. Rosales:

I am writing on behalf of Supporters Alliance for Environmental Responsibility ("SAFER") regarding the Initial Study and Mitigated Negative Declaration ("IS/MND") prepared for the Hardt and Brier Business Park Project (SCH No. 2023100916), including all actions related or referring to the proposed development of five new concrete tilt-up buildings with a combined total of 81,210 sq. ft at Hardt Street and East Brier Drive (APNs 0281-301-17, 0281-311-06, -07, -08, -11, -12, -18, and -19) in the City of San Bernardino("Project"), to be heard as Agenda Item No. 2 at the December 13, 2023 Development Environmental Review Committee meeting.

After reviewing the IS/MND, we conclude that there is a fair argument that the Project may have adverse environmental impacts that have not been analyzed and mitigated. Therefore,

2.1

Comment on MND, Hardt and Brier Business Park Project (SCH No. 2023100916) DERC Meeting Agenda Item No. 2 December 13, 2023 Page 2 of 13

we request that the City of San Bernardino prepare an environmental impact report ("EIR") for the Project pursuant to the California Environmental Quality Act ("CEQA"), Public Resources Code ("PRC") section 21000, et seq.

This comment has been prepared with the assistance of expert wildlife biologist Dr. Shawn Smallwood, Ph.D. Dr. Smallwood's comment and curriculum vitae are attached as Exhibit A hereto and is incorporated herein by reference in its entirety.

PROJECT DESCRIPTION

The Project proposes the development and establishment of five new speculative business park/service commercial buildings with a total combined footprint of 81,210 square feet (SF) on eight parcels encompassing approximately 5.81 acres adjacent to Hardt Street and East Brier Drive. The site is identified by Assessor's Parcel Numbers (APNs) 0281-301-17, 0281-311-06, -07, -08, -11, -12, -18, and -19. Four parcels (APNs 0281-301-17, 0281-311-08, -07, -06) are located north of Hardt Street. The remaining four parcels are located south of Hardt Street. APN's 0281-311-11 and 0281-311-12 are to the east and directly south of Hardt Street and APN's 0281-311-18 and 0281-311-19 are further to the south, directly north of East Brier Drive. The IS/MND asserts that the Project site is undeveloped and vacant with exposed soil and sparse vegetation.

LEGAL STANDARD

As the California Supreme Court has held, "[i]f no EIR has been prepared for a nonexempt project, but substantial evidence in the record supports a fair argument that the project may result in significant adverse impacts, the proper remedy is to order preparation of an EIR." (*Communities for a Better Env't v. South Coast Air Quality Mgmt. Dist.* (2010) 48 Cal.4th 310, 319–20 ("*CBE v. SCAQMD*") (citing *No Oil, Inc. v. City of Los Angeles* (1974) 13 Cal.3d 68, 75, 88; *Brentwood Assn. for No Drilling, Inc. v. City of Los Angeles* (1982) 134 Cal.App.3d 491, 504–05).) "Significant environmental effect" is defined very broadly as "a substantial or potentially substantial adverse change in the environment." (PRC § 21068; *see also* 14 CCR § 15382.) An effect on the environment need not be "momentous" to meet the CEQA test for significance; it is enough that the impacts are "not trivial." (*No Oil, Inc.*, 13 Cal.3d at 83.) "The 'foremost principle' in interpreting CEQA is that the Legislature intended the act to be read so as to afford the fullest possible protection to the environment within the reasonable scope of the statutory language." (*Communities for a Better Env't v. Cal. Res. Agency* (2002) 103 Cal.App.4th 98, 109 ("*CBE v. CRA*").)

The EIR is the very heart of CEQA. (*Bakersfield Citizens for Local Control v. City of Bakersfield* (2004) 124 Cal.App.4th 1184, 1214 ("*Bakersfield Citizens*"); *Pocket Protectors v. City of Sacramento* (2004) 124 Cal.App.4th 903, 927.) The EIR is an "environmental 'alarm bell' whose purpose is to alert the public and its responsible officials to environmental changes before they have reached the ecological points of no return." (*Bakersfield Citizens*, 124 Cal.App.4th at 1220.) The EIR also functions as a "document of accountability," intended to "demonstrate to an apprehensive citizenry that the agency has, in fact, analyzed and considered

2.2

Comment on MND, Hardt and Brier Business Park Project (SCH No. 2023100916) DERC Meeting Agenda Item No. 2 December 13, 2023 Page 3 of 13

the ecological implications of its action." (Laurel Heights Improvements Assn. v. Regents of Univ. of Cal. (1988) 47 Cal.3d 376, 392.) The EIR process "protects not only the environment but also informed self-government." (Pocket Protectors, 124 Cal.App.4th at 927.)

An EIR is required if "there is substantial evidence, in light of the whole record before the lead agency, that the project may have a significant effect on the environment." (PRC § 21080(d); *see also Pocket Protectors*, 124 Cal.App.4th at 927.) In very limited circumstances, an agency may avoid preparing an EIR by issuing a negative declaration, a written statement briefly indicating that a project will have no significant impact thus requiring no EIR (14 CCR § 15371), only if there is not even a "fair argument" that the project will have a significant environmental effect. (PRC §§ 21100, 21064.) Since "[t]he adoption of a negative declaration . . . has a terminal effect on the environmental review process," by allowing the agency "to dispense with the duty [to prepare an EIR]," negative declarations are allowed only in cases where "the proposed project will not affect the environment at all." (*Citizens of Lake Murray v. San Diego* (1989) 129 Cal.App.3d 436, 440.)

Where an initial study shows that the project may have a significant effect on the environment, a mitigated negative declaration may be appropriate. However, a mitigated negative declaration is proper *only* if the project revisions would avoid or mitigate the potentially significant effects identified in the initial study "to a point where clearly no significant effect on the environment would occur, and...there is no substantial evidence in light of the whole record before the public agency that the project, as revised, may have a significant effect on the environment." (PRC §§ 21064.5, 21080(c)(2); *Mejia v. City of Los Angeles* (2005) 130 Cal.App.4th 322, 331.) In that context, "may" means a reasonable possibility of a significant effect on the environment. (PRC §§ 21082.2(a), 21100, 21151(a); *Pocket Protectors*, 124 Cal.App.4th at 927; *League for Protection of Oakland's etc. Historic Res. v. City of Oakland* (1997) 52 Cal.App.4th 896, 904–05.)

Under the "fair argument" standard, an EIR is required if any substantial evidence in the record indicates that a project may have an adverse environmental effect—even if contrary evidence exists to support the agency's decision. (14 CCR § 15064(f)(1); *Pocket Protectors*, 124 Cal.App.4th at 931; *Stanislaus Audubon Society v. County of Stanislaus* (1995) 33 Cal.App.4th 144, 150-51; *Quail Botanical Gardens Found., Inc. v. City of Encinitas* (1994) 29 Cal.App.4th 1597, 1602.) The "fair argument" standard creates a "low threshold" favoring environmental review through an EIR rather than through issuance of negative declarations or notices of exemption from CEQA. (*Pocket Protectors*, 124 Cal.App.4th at 928.)

The "fair argument" standard is virtually the opposite of the typical deferential standard accorded to agencies. As a leading CEQA treatise explains:

This 'fair argument' standard is very different from the standard normally followed by public agencies in their decision making. Ordinarily, public agencies weigh the evidence in the record and reach a decision based on a preponderance of the evidence. [Citation]. The fair argument standard, by contrast, prevents the lead agency from weighing competing evidence to determine who has a better Comment on MND, Hardt and Brier Business Park Project (SCH No. 2023100916) DERC Meeting Agenda Item No. 2 December 13, 2023 Page 4 of 13 argument concerning the likelihood or extent of a potential environmental impact. (Kostka & Zishcke, Practice Under the CEQA, §6.37 (2d ed. Cal. CEB 2021).) The Courts have explained that "it is a question of law, not fact, whether a fair argument exists, and the courts owe no deference to the lead agency's determination. Review is de novo, with a preference for resolving doubts in favor of environmental review." (Pocket Protectors, 124 Cal.App.4th at 928 (emphasis in original).) CEQA requires that an environmental document include a description of the project's 2.3 environmental setting or "baseline." (CEQA Guidelines § 15063(d)(2).) The CEQA "baseline" is Cont. the set of environmental conditions against which to compare a project's anticipated impacts. (CBE v. SCAQMD, 48 Cal.4th at 321.) CEQA Guidelines section 15125(a) states, in pertinent part, that a lead agency's environmental review under CEQA: ...must include a description of the physical environmental conditions in the vicinity of the project, as they exist at the time [environmental analysis] is commenced, from both a local and regional perspective. This environmental setting will normally constitute the baseline physical conditions by which a Lead Agency determines whether an impact is significant. (See Save Our Peninsula Committee v. County of Monterey (2001) 87 Cal.App.4th 99, 124-25 ("Save Our Peninsula").) As the court of appeal has explained, "the impacts of the project must be measured against the 'real conditions on the ground,'" and not against hypothetical permitted levels. (Id. at 121-23.) DISCUSSION I. THERE IS SUBSTANTIAL EVIDENCE OF A FAIR ARGUMENT THAT THE PROJECT MAY HAVE SIGNIFICANT BIOLOGICAL RESOURCES IMPACTS REQUIRING AN EIR. After review of the IS/MND, wildlife biologist Dr. Shawn Smallwood, Ph.D., concludes that the Project may have significant impacts on several special status species. An EIR is required to mitigate these impacts. 2.4 Dr. Smallwood's conclusions were informed by the site visit of his associate, wildlife biologist Noriko Smallwood in November 2023. Noriko Smallwood visited the site for 3.18

biologist Noriko Smallwood in November 2023. Noriko Smallwood visited the site for 3.18 hours from 06:43 to 09:54 hours on November 23, 2023. (Ex. A, p. 1.) During the site visits, Noriko saw and photographed "California horned lark (Photo 4), California gull (Photo 5), red-tailed hawk (Photos 6-9), lesser goldfinch and house finch (Photos 10 and 11), Nuttall's woodpecker and northern flicker (Photos 12 and 13), western meadowlark (Photos 14-16), black phoebe and white-crowned sparrow (Photos 17 and 18), northern mockingbird and Cassin's kingbird (Photos 19 and 20), Anna's hummingbird and California towhee (Photos 21 and 22), Eurasian collared-dove and Canada goose (Photos 23 and 24), common raven (Photos 25-27), among the other species listed in Table 1. The site also supports pollinating insects (Photos 28

Comment on MND, Hardt and Brier Business Park Project (SCH No. 2023100916) DERC Meeting Agenda Item No. 2 December 13, 2023 Page 5 of 13	
and 29) and many other types of biological organisms." (<i>Id.</i> , pp. 2-11 & Table 1.) She "detected 27 species of vertebrate wildlife at or adjacent to the project site, including 5 species with special status (Table 1)." (<i>Id.</i> , p. 2.)	2.4 Cont.
Additionally, based on database reviews and site visits, Dr. Smallwood found that 134 special-status species of wildlife are known to occur near enough to the site to warrant analysis of occurrence potential (Ex. A, p. 17; <i>see also id.</i> , pp. 19-23 (Table 2).) Of these 134 species, 5 (4%) were recorded on or adjacent to the project site through Noriko Smallwood's survey, "and another 34 (25%) species have been documented within 1.5 miles of the site ('Very close'), another 24 (18%) within 1.5 and 4 miles ('Nearby'), and another 61 (46%) within 4 to 30 miles ('In region'). Nearly half (47%) of the species in Table 2 have been reportedly seen within 4 miles of the project site." (<i>Id.</i>)	2.5
Dr. Smallwood concludes that the project site "supports multiple special-status species of wildlife and carries the potential for supporting many more special-status species of wildlife based on proximity of recorded occurrences." (<i>Id.</i> , p. 17.) As a result, "[t]he site is far richer in special-status species than is characterized in the IS/MND." (<i>Id.</i>)	
A. The IS/MND Fails to Adequately Document Baseline Conditions.	
Dr. Smallwood reviewed the IS/MND and the General Biological Assessment it relies on ("GBA") and found the following issues related to the wildlife baseline that the IS/MND and GBA relied upon:	
 The GBA relies on the reconnaissance survey performed by Hernandez Environmental Services on November 5, 2021. According to Dr. Smallwood, the survey provides "no methodological details," other than the fact that "[t]wo biologists from Hernandez Environmental Services walked transects separated by 50 feet" Dr. Smallwood notes that "[t]here is no report of what time the survey began, nor how long the survey lasted. No checklist is shared of habitat elements that the biologists might have used during their survey. No explanation is provided of whether or how animal behavior data or other evidence contributed to the biologist's assessment of the site for its importance to animal movement. It is therefore difficult to assess survey outcomes relative to survey effort and methods." (Ex. A, p. 15.) 	2.6
• Hernandez Environmental Services reported detecting only two species of vertebrate wildlife on the project site, including rock pigeon and song sparrow. Dr. Smallwood explains that while "Noriko did not detect the song sparrows on site, she did detect 26 species that Hernandez Environmental Services did not. Noriko detected 13.5 times the number of vertebrate wildlife species detected by Hernandez Environmental Services, and she did it at the same time of year and over only 3.18 hours of survey. In fact, within only the first minute of her survey, Noriko detected twice the number of species reportedly detected by Hernandez Environmental Services. Furthermore,	2.7

Comment on MND, Hardt and Brier Business Park Project (SCH No. 2023100916) DERC Meeting Agenda Item No. 2 December 13, 2023 Page 6 of 13

Noriko reported that the site was very active with wildlife throughout her survey. She observed large flocks of house finch, western meadowlark, California horned lark, and American pipit, as well as four red-tailed hawks on site, one of which was on site for the entirety of her survey. There were also numerous common ravens on site throughout her survey. Based on Noriko's survey, the existing environmental setting of the project site is entirely different from the setting characterized by Hernandez Environmental Services." (Ex. A, pp. 15-16.)

- Dr. Smallwood states that "[t]he IS/MND ... reports, 'no special-status wildlife species were observed onsite during the field investigation conducted on November 5, 2021.' However, whereas this report could be factual, it is misleading to the readers of the IS/MND. Reconnaissance surveys for wildlife are not designed to detect special-status species. Special-status species can be detected during such surveys, as Noriko demonstrated at the project site, but these surveys are not formulated to detect[] them, nor are there minimum standards to be met in these surveys to support absence determinations. For the latter purpose, protocol-level detection surveys have been formulated by species experts. Hernandez Environmental Services ..., the IS/MND's characterization of the existing environmental setting is therefore incomplete and inaccurate." (Ex. A, p. 16 (citing IS/MND, p. 61).)
- Dr. Smallwood explains that "[o]nly 43 (32%) of the species in Table 2 are analyzed for occurrence potential in the IS/MND. Of these, the IS/MND concludes that all are 'not present,' which is another way of saying they are absent. Except for species whose habitat is compellingly absent from the site, absence determinations are inappropriate based on the evidence gathered by Hernandez Environmental Services []. Absence determinations are supportable only after species-specific protocol-level detection surveys have been completed to the standards of the protocols, and the species were nevertheless not detected. No such surveys have been completed. It is inappropriate to conclude that a species is absent simply by looking at a site, and it is especially inappropriate to do so for 43 species of wildlife. The findings of Hernandez Environmental Services are not supportable." (Ex. A, p. 17.)
- Additionally, Dr. Smallwood notes that "[0]f the special-status species that Hernandez Environmental Services ... claim to be absent from the project site, two – Cooper's hawk and California horned lark – were found by Noriko either on site or immediately adjacent to the site. Occurrence records of another 11 supposedly absent special-status species have been reported within only 1.5 miles of the site, and another 9 have been reported within 1.5 and 4 miles of the project site, and another 17 have been reported within 4 and 30

2.7

Cont.

2.8

2.9

2.10

Comment on MND, Hardt and Brier Business Park Project (SCH No. 2023100916) DERC Meeting Agenda Item No. 2 December 13, 2023 Page 7 of 13	
miles of the project site. The findings of Hernandez Environmental Services are not credible." (Ex. A, p. 17.)	2.10 Cont.
 Dr. Smallwood also points out that "Hernandez Environmental Services concludes all special-status plant species are absent, except for smooth tarplant, which is reportedly present. However, the IS/MND reports that Hernandez Environmental Services found no special-status plant species during its reconnaissance survey in 2021. The discovery of a CNDDB occurrence record of smooth tarplant on the project site from 2003 prompted a follow-up survey on 20 May 2023, when Hernandez Environmental Services (2023) found 300 individuals of smooth tarplant As an annual that blooms in spring and summer, the 5 November 2021 reconnaissance survey was the wrong time of year to survey for smooth tarplant, as the follow-up survey demonstrated with the finding of 300 individual plants However, not even the follow-up survey of 20 May 2023 met the minimum standards of the CDFW (2018) reconnaissance survey guidelines for plants. Hernandez Environmental Services (2023) did not perform multiple surveys in the blooming season, nor did it survey areference site or summarize the qualifications of its survey personnel The minimum standards of the CDFW (2018) survey guidelines for plants have not been met. The IS/MND is incomplete and likely inaccurate." (Ex. A, pp. 17-18.) 	2.11
 Lastly, Dr. Smallwood notes that "[t]he IS/MND next asserts that 'removal of the onsite smooth tarplant during Project construction would not constitute as a significant direct or indirect impact through habitat modifications, on any species identified as a candidate, sensitive, or special status, and no mitigation would be required." This assertion pretends that smooth tarplant is not a special-status species, and that its removal would qualify as take only if it is regarded as habitat to some other special-status species. But smooth tarplant is a special-status species. Destroying 300 individuals of a rare plant species would easily qualify as a significant impact." (Ex. A, p. 18 (citing IS/MND, p. 60.) 	2.12
In conclusion, the IS/MND's insufficient baseline fails to adequately evaluate the significance of the impacts to special-status species of wildlife. As a result, Noriko Smallwood and Dr. Smallwood's expert observations are substantial evidence of a fair argument that wildlife impacts may occur as a result of the Project. Thus, the Project requires an EIR to properly mitigate wildlife impacts of the Project.	2.13
B. The Project will have a potentially significant impact on special-status species as a result of lost habitat and lost breeding capacity. These are significant impacts that have not been analyzed in the IS/MND. While habitat loss results in the immediate numerical decline of birds and other animals, it also results in a permanent loss of productive capacity. (Id.) Dr. Smallwood found that Project-related habitat	2.14
	-

Comment on MND, Hardt and Brier Business Park Project (SCH No. 2023100916) DERC Meeting Agenda Item No. 2 December 13, 2023 Page 8 of 13	
loss and lost breading capacity will have a potentially significant impact on special-status species.	2.14 Cont.
Dr. Smallwood analyzed the lost breading capacity likely to result from the Project. He started by evaluating two studies that show bird nesting densities between 32.8 and 35.8 bird nests per acre, for an average of 34.3 bird nests per acre. (<i>Id.</i> (citing Young (1948) and Yahner (1982), respectively.) To acquire a total nest density closer to conditions of the Project site, Dr. Smallwood surveyed a fragmented 12.74-acre site surrounded on three sides by residential developments in Rancho Cordova 30 times from March through the first half of August. (<i>Id.</i>) According to Dr. Smallwood, the "[1]otal nest density of birds on this site was 2.12 nests per acre on the portion of the study area that was composed of annual grassland with a scattering of trees and after omitting all the nests that were in trees (leaving only ground nests)." (<i>Id.</i>) Additionally, "[0]n 4.29 acres of grassland in the San Jacinto Wildlife Area, Noriko tabulated 2.79 bird nests/acre last spring. Applying the mean total nest density between [Dr. Smallwood and Noriko's] two survey efforts to the 5.81 acres of the project site, [Dr. Smallwood] predict[s] the project site supports 14.3 bird nests/year." (Ex. A, p. 24.) As such, Dr. Smallwood concludes that "[1]he loss of 14.3 nest sites of birds would qualify as a significant project impact that has not been quantitatively addressed in the IS/MND." (<i>Id.</i>) Mased on an average of 2.9 fledglings per nest and an average bird generation time of 5 years, the Project would prevent the production of 47.5 birds per year. (<i>Id.</i> , pp. 24-25 (citing Young (1948) and Smallwood (2022), respectively).) Neither the IS/MND nor the GBA assess the lost breeding capacity of birds that would result from the Project. (<i>See</i> Ex. A, pp. 24-25.) The potential loss of 47.5 birds in California annually following construction of this Project easily qualifies as a significant and substantial impact to special-status species that has not been analyzed.	2.15
An EIR is required to fully analyze the Project's impact on lost breeding capacity, and to mitigate that impact.	
C. The Project will have a potentially significant impact on wildlife movement.	
Dr. Smallwood explains in his comments that why the Project will have a significant impact on wildlife movement:	
The project, due to its elimination of at least 5.81 acres of vegetation cover and due to its insertion of 5 new buildings into the aerospace used by birds, bats and butterflies[,] would cut wildlife off from one of the last remaining stopover and staging opportunities in the project area, forcing volant wildlife to travel even farther between remaining stopover sites. This impact would be significant, and as the project is currently proposed, it would be unmitigated.	2.16
(Ex. A, p. 25.)	

Dr. Smallwood's expert comments are substantial evidence of a significant impact that 2.16 Cont. The IS/MND improperly dismisses the Project's potential to significantly impact wildlife movement by improperly focusing on wildlife corridors, reasoning that: 2.17 Usually, mountain canyons or riparian corridors are used by wildlife as corridors. The project site is flat and surrounded by urban development. No wildlife movement corridors were found to be present on the project site. (IS/MND, Appendix B, p. 10.) 2.17 However, as Dr. Smallwood points out, "these conclusions lack supporting evidence," because Hernandez Environmental Services reports no survey methodology designed to determine whether wildlife rely on the site for movement in the region, "and "[There was no sampling regime and there was no program of observation to record wildlife movement patterns, nor to qualitatively assess them. Based on what is reported. Hernandez Environmental Services did not record or measure wildlife movement in the SMND regarding wildlife movement on the project site are speculative and conclusory." (Id.) 2.18 Additionally, the IS/MND's conclusions regarding effects on wildlife movement rely on a false CEQA standard. (Id.) As Dr. Smallwood states, "[The primary phrase of the CEQA standard (Id.) As Dr. Smallwood states, "[The primary phrase of the CEQA standard. (Id.) As Dr. Smallwood states, "[The primary phrase of the CEQA standard (Id.) As Dr. Smallwood states, "Id.] whether, among other they on a stanging during migration, dispersal, and home range patrol." (Id.; see also CEQA Guidelines, App. G. p. 333-34 (stating that the CEQA significance threshold is whether, among other this project is the vibralife species) Impacts to wildlife movement in the region, an EIR nee	Comment on MND, Hardt and Brier Business Park Project (SCH No. 2023100916) DERC Meeting Agenda Item No. 2 December 13, 2023 Page 9 of 13	
movement by improperly focusing on wildlife corridors, reasoning that: Usually, mountain canyons or riparian corridors are used by wildlife as corridors. The project site is flat and surrounded by urban development. No wildlife movement corridors were found to be present on the project site. (IS/MND, Appendix B, p. 10.) 2.17 Mowever, as Dr. Smallwood points out, "these conclusions lack supporting evidence," because Hermandez Environmental Services reports no survey methodology designed to determine whether wildlife roly on the site for movement in the region," and "[1]here was no sampling regime and there was no program of observation to record wildlife movement patterns, nor to quantify them or to qualitatively assess them. Based on what is reported, Hermandez Environmental Services did not record or measure wildlife movement in any way." (Ex. A, p. 25.) As such, Dr. Smallwood states that "[1]the conclusions of the [GBA] and the IS/MND regarding wildlife movement net project site are speculative and conclusory." (Id.) 2.18 Additionally, the IS/MND's conclusions regarding effects on wildlife movement rely on a false CEQA standard. (Id.) As Dr. Smallwood states, "[1]the primary phrase of the CEQA standard goes to wildlife movement regardless of whether the movement is channeled by a corridor. In fact, a site such as the project site is critically important for wildlife movement part of anthropogenic uses, forcing more species of volant wildlife to use the site for stopover and staging during migration, dispersal, and home range patrol." (Id.; see also CEQA Guidelines, Ap. G, pp. 333-34 (stating that the CEQA significance threshold is whether, among other tings, a project will "[1]therfere substantially with the movement may occur with or without the presence of a wildlife corridor. 2.18 D. Ine Project's traffic wil		
The project site is flat and surrounded by urban development. No wildlife movement corridors were found to be present on the project site. (IS/MND, Appendix B, p. 10.)2.172.17Were responding to the site for movement in the region," and "[[]here was no sampling regime and there was no program of observation to record wildlife movement patterns, nor to quantify them or to qualitatively assess them. Based on what is reported, Hermandez Environmental Services (id on trecord or measure wildlife movement in any way." (Ex. A, p. 25.) As such, Dr. Smallwood states that "[t]he conclusions of the [GBA] and the IS/MND regarding wildlife movement on the project site are speculative and conclusory." (Id.)2.18Additionally, the IS/MND's conclusions regarding effects on wildlife movement rely on a false CEQA standard. (Id.) As Dr. Smallwood states, "[t]he primary phrase of the CEQA standard goes to wildlife movement regardless of whether the movement is channeled by a 		
 Hernandez Environmental Services reports no survey methodology designed to determine whether wildlife rely on the site for movement in the region," and "[f]here was no sampling regime and there was no program of observation to record wildlife movement patterns, nor to quantify them or to qualitatively assess them. Based on what is reported, Hernandez Environmental Services did not record or measure wildlife movement in any way." (Ex. A, p. 25.) As such, Dr. Smallwood states that "[t]he conclusions of the [GBA] and the IS/MND regarding wildlife movement on the project site are speculative and conclusory." (<i>Id.</i>) Additionally, the IS/MND's conclusions regarding effects on wildlife movement rely on a false CEQA standard. (<i>Id.</i>) As Dr. Smallwood states, "[t]he primary phrase of the CEQA standard goes to wildlife movement regardless of whether the movement is channeled by a corridor. In fact, a site such as the project site is critically important for wildlife movement because it composes an increasingly diminishing area of open space within a growing expanse of anthropogenic uses, forcing more species of volant wildlife to use the site for stopover and staging during migration, dispersal, and home range patrol." (<i>Id.</i>; <i>see</i> also CEQA Guidelines, App. G, pp. 333-34 (stating that the CEQA significance threshold is whether, among other things, a project will "[i]hterfere substantially with the movement in any occur with or without the presence of a wildlife corridor. Because the Project would interfere with wildlife movement in the region. D. The Project's traffic will significantly impact special-status species. Dr. Smallwood identifies the serious impacts that increased traffic has on wildlife. (Ex. A, pp. 25-29.) Analyzing the potential impact on wildlife due to vehicle collisions is especially important because "traffic impacts have taken devastating tolls on wildlife," across North America. (<i>Id.</i>, p. 26 (citing Forman et al. 2003.) In t	The project site is flat and surrounded by urban development. No wildlife movement corridors were found to be present on the project site. (IS/MND,	2.17
 a false CEQA standard. (<i>Id.</i>) As Dr. Smallwood states, "[t]he primary phrase of the CEQA standard goes to wildlife movement regardless of whether the movement is channeled by a corridor. In fact, a site such as the project site is critically important for wildlife movement because it composes an increasingly diminishing area of open space within a growing expanse of anthropogenic uses, forcing more species of volant wildlife to use the site for stopover and staging during migration, dispersal, and home range patrol." (<i>Id.</i>; <i>see also</i> CEQA Guidelines, App. G, pp. 333-34 (stating that the CEQA significance threshold is whether, among other things, a project will "[i]nterfere substantially with the movement of any native resident or migratory fish or wildlife species").) Impacts to wildlife movement may occur with or without the presence of a wildlife corridor. D. The Project's traffic will significantly impact special-status species. Dr. Smallwood identifies the serious impacts that increased traffic has on wildlife. (Ex. A, pp. 25-29.) Analyzing the potential impact on wildlife due to vehicle collisions is especially important because "traffic impacts have taken devastating tolls on wildlife," across North America. (<i>Id.</i>, p. 26 (citing Forman et al. 2003).) In the United States alone, estimates for "avian mortality on roads is 2,200 to 8,405 deaths per 100 km per year, or 89 million to 340 million 	Hernandez Environmental Services reports no survey methodology designed to determine whether wildlife rely on the site for movement in the region," and "[t]here was no sampling regime and there was no program of observation to record wildlife movement patterns, nor to quantify them or to qualitatively assess them. Based on what is reported, Hernandez Environmental Services did not record or measure wildlife movement in any way." (Ex. A, p. 25.) As such, Dr. Smallwood states that "[t]he conclusions of the [GBA] and the IS/MND	
to be prepared to address and mitigate the Project's impacts on wildlife movement in the region. D. The Project's traffic will significantly impact special-status species. Dr. Smallwood identifies the serious impacts that increased traffic has on wildlife. (Ex. A, pp. 25-29.) Analyzing the potential impact on wildlife due to vehicle collisions is especially important because "traffic impacts have taken devastating tolls on wildlife," across North America. (<i>Id.</i> , p. 26 (citing Forman et al. 2003).) In the United States alone, estimates for "avian mortality on roads is 2,200 to 8,405 deaths per 100 km per year, or 89 million to 340 million	a false CEQA standard. (<i>Id.</i>) As Dr. Smallwood states, "[t]he primary phrase of the CEQA standard goes to wildlife movement regardless of whether the movement is channeled by a corridor. In fact, a site such as the project site is critically important for wildlife movement because it composes an increasingly diminishing area of open space within a growing expanse of anthropogenic uses, forcing more species of volant wildlife to use the site for stopover and staging during migration, dispersal, and home range patrol." (<i>Id.</i> ; <i>see also</i> CEQA Guidelines, App. G, pp. 333-34 (stating that the CEQA significance threshold is whether, among other things, a project will "[i]nterfere substantially with the movement of any native resident or migratory fish or wildlife species").) Impacts to wildlife movement may occur with or	2.18
Dr. Smallwood identifies the serious impacts that increased traffic has on wildlife. (Ex. A, pp. 25-29.) Analyzing the potential impact on wildlife due to vehicle collisions is especially important because "traffic impacts have taken devastating tolls on wildlife," across North America. (<i>Id.</i> , p. 26 (citing Forman et al. 2003).) In the United States alone, estimates for "avian mortality on roads is 2,200 to 8,405 deaths per 100 km per year, or 89 million to 340 million		
A, pp. 25-29.) Analyzing the potential impact on wildlife due to vehicle collisions is especially important because "traffic impacts have taken devastating tolls on wildlife," across North America. (<i>Id.</i> , p. 26 (citing Forman et al. 2003).) In the United States alone, estimates for "avian mortality on roads is 2,200 to 8,405 deaths per 100 km per year, or 89 million to 340 million	D. The Project's traffic will significantly impact special-status species.	
	A, pp. 25-29.) Analyzing the potential impact on wildlife due to vehicle collisions is especially important because "traffic impacts have taken devastating tolls on wildlife," across North America. (<i>Id.</i> , p. 26 (citing Forman et al. 2003).) In the United States alone, estimates for "avian mortality on roads is 2,200 to 8,405 deaths per 100 km per year, or 89 million to 340 million	2.19

Comment on MND, Hardt and Brier Business Park Project (SCH No. 2023100916) DERC Meeting Agenda Item No. 2	
December 13, 2023 Page 10 of 13	
Vehicle collisions have accounted for the deaths of many thousands of amphibian, reptile, mammal, bird, and arthropod fauna, and the impacts have often been found to be significant at the population level (Forman et al. 2003).	
(Ex. A, pp. 25-26.) Furthermore, a recent study conducted on traffic-caused wildlife mortality found "1,275 carcasses of 49 species of mammals, birds, amphibians and reptiles over 15 months of searches" "along a 2.5 mile stretch of Vasco Road in Contra Costa County, California." (<i>Id.</i> , p. 26 (citing Mendelsohn et al. 2009).)	
Dr. Smallwood conducted an analysis to determine how the increased traffic generated by the Project would impacts to local wildlife and special-status species. (<i>Id.</i>)	2.19 Cont.
Dr. Smallwood's estimated that the Project will result in 1,670,490 annual VMT, which would cause "915 vertebrate wildlife fatalities per year," which "would cause substantial, significant impacts to wildlife." (Ex. A, pp. 27-28.) Therefore, he concludes that "[a] fair argument can be made for the need to prepare an EIR to appropriately analyze the potential impacts of project-generated automobile traffic on wildlife." (<i>Id.</i> , p. 28.)	
Additionally, Dr. Smallwood notes that "[m]itigation measures to improve wildlife safety along roads are available and are feasible," and therefore, "need exploration for their suitability with the proposed project." (<i>Id.</i>) Specifically, Dr. Smallwood suggests compensatory mitigation in the form of "funding research to identify fatality patterns and effective impact reduction measures such as reduced speed limits and wildlife under-crossings or overcrossings of particularly dangerous road segments," and "donations to wildlife rehabilitation facilities." (<i>Id.</i> , p. 30.)	
The IS/MND fails to recognize at all this potential significant impact of the Project. Because Dr. Smallwood's comments constitute substantial evidence of a fair argument that the Project may have a significant impact on wildlife in the vicinity, an EIR must be prepared to assess this impact and identify appropriate mitigation.	2.20
E. The Project will have a potentially significant cumulative impacts on wildlife.	
The IS/MND fails to adequately analyze the cumulative impacts to wildlife from the Project by improperly implying that cumulative impacts are in reality only residual impacts as a result of incomplete mitigation from project-level impacts. (Ex. A, pp. 28-29.) For example, the Dr. Smallwood notes that "[t]he IS/MND asserts that ' potential Project-related impacts are either less than significant or would be less than significant with mitigation incorporated.' And, 'Given that the potential Project-related impacts would be mitigated to a less than significant level, implementation of the proposed Project would not result in impacts that are cumulatively considerable when evaluated with the impacts of other current projects, or the effects of probable future projects.'" (<i>Id.</i> , p. 28.) However, the IS/MND's implied standard is not the standard of cumulative effects required under CEQA. (<i>Id.</i>) CEQA defines cumulative impacts, and it outlines two general approaches for performing the required cumulative analysis. (<i>See</i> 14 CCR §	2.21
15130; PRC § 21083(b)(2).)	

Comment on MND, Hardt and Brier Business Park Project (SCH No. 2023100916) DERC Meeting Agenda Item No. 2 December 13, 2023 Page 11 of 13

Here, the IS/MND's cumulative "analysis" is based on flawed logic. The conclusion that the Project will have no cumulative impact because each individual impact has been reduced to a less-than-significant level relies on the exact argument CEQA's cumulative impact analysis is meant to protect against. The entire purpose of the cumulative impact analysis is to prevent the situation where mitigation occurs to address project-specific impacts, without looking at the bigger picture. This argument, applied over and over again, has resulted in major environmental damage, and is a major reason why CEQA was enacted. As the Court stated in *CBE v. CRA*:

Cumulative impact analysis is necessary because the full environmental impact of a proposed project cannot be gauged in a vacuum. One of the most important environmental lessons that has been learned is that environmental damage often occurs incrementally from a variety of small sources. These sources appear insignificant when considered individually, but assume threatening dimensions when considered collectively with other sources with which they interact.

(CBE v. CRA, 103 Cal.App.4th at 114 (citations omitted).) As such, the IS/MND misrepresented the standard and failed to perform an appropriate analysis.

Dr. Smallwood's comments include at Table 3 an example of how a cumulative analysis can begin. According to Dr. Smallwood:

Table 3 includes a recently proposed project in [the] City of San Bernardino – the Amazing 34 project, which I predicted would result in 500 wildlife-vehicle collision fatalities annually. Several other currently proposed similar projects are listed, as well. The City's web site includes 28 industrial/commercial projects in the planning phase, all of which should contribute to an expanded version of Table 3. But even considering only the four projects in Table 3, 15,519 annual wildlife fatalities are predictable based on the volumes of traffic that would be generated by these projects. This is an example of cumulative impacts to wildlife that has not been addressed in the IS/MND.

(Ex. A, pp. 28-29 & Table 3.) Therefore, Dr. Smallwood concludes:

At least a fair argument can be made for the need to prepare a new EIR to appropriately analyze potential project contributions to cumulative impacts to wildlife in the City. To do this, ongoing development in the City needs to be examined for its contributions to habitat fragmentation and how this fragmentation is affecting wildlife movement in the region. It also needs to examine City-wide annual VMT and to what degree this VMT is contributing to wildlife-vehicle collision mortality.

(*Id.*, p. 29.) Thus, an EIR must be prepared to include an adequate, serious analysis of the Project's cumulative impacts on wildlife.

2.21

Cont.

Comment on MND, Hardt and Brier Business Park Project (SCH No. 2023100916) DERC Meeting Agenda Item No. 2 December 13, 2023 Page 12 of 13	
F. The pre-construction survey mitigation measures are not sufficient to address potential impacts to birds that may be present at the site.	
Dr. Smallwood has reviewed the proposed wildlife impact mitigation identified in the IS/MND related to pre-construction surveys for nesting birds and nesting bird buffers (i.e. Mitigation Measures BIO-1 and BIO-2). (<i>See</i> Ex. A, pp. 29-30.) He concludes the mitigation is not sufficient to reduce impacts to a less-than-significant level.	
Although Dr. Smallwood agrees with the need for pre-construction surveys and buffers for birds at the Project site, he states:	
Whereas I concur that preconstruction, take-avoidance surveys should be completed, in my experience, the majority of bird nests would not be found by biologists assigned to the survey. For instance, I surveyed for grassland nesters, including as part of an intensive survey effort that I performed from March through mid-August 2023 on another Central Valley site. I surveyed the site 30 times. I found that the nests of grassland birds are the most difficult to locate. Cavity nesters can more effectively defend their nests against predators, whereas ground nesters are highly vulnerable to predation, and thus the most cryptic of nesters. Ground nesters, which include bird species that occur at the project site, are highly adept at concealing their nests both physically and behaviorally. Based on my experience, it is highly likely that preconstruction survey would fail to find any of the nests of ground-nesting birds that truly occur on the project site. The IS/MND's implication that preconstruction survey would reduce potential impacts to nesting birds to less-than-significant is unsubstantiated by evidence in the IS/MND. It would help to cite examples of the success of this measure applied elsewhere. (<i>Id.</i> , p. 29.)	2.22
This mitigation language allows a single individual to make a subjective decision, outside the public's view, to determine the buffer area for any given species. This measure lacks objective criteria, and is unenforceable. (<i>Id.</i> , pp. 29-30.)	
In addition to pre-construction surveys, Dr. Smallwood recommends several other mitigation measures to help reduce impacts to biological resources on the project site. (<i>See id.</i> , p. 30.) In addition to the need for additional mitigation measures, an EIR should be prepared detailing how the results of preconstruction surveys will be reported.	2.23
CONCLUSION	
For the foregoing reasons, the IS/MND for the Project should be withdrawn, an EIR should be prepared, and the draft EIR should be circulated for public review and comment in accordance with CEQA. Thank you for considering these comments.	2.24

Sincerely,

Comment on MND, Hardt and Brier Business Park Project (SCH No. 2023100916) DERC Meeting Agenda Item No. 2 December 13, 2023 Page 13 of 13

Vatoria Spirit

Victoria Yundt LOZEAU | DRURY LLP

Response to Comment Letter 2: Supporters Alliance for Environmental Responsibility (SAFER), dated December 13, 2023.

February 7, 2024

Mike Rosales, Chairperson Community Development Department City of San Bernardino 201 North E St San Bernardino, CA 92401



RE: Supporters Alliance for Environmental Responsibility comment letter on Initial Study and Mitigated Negative Declaration ("IS/MND") prepared for the Hardt and Brier Business Park Project (SCH No. 2023100916), dated December 13, 2023.

Hernandez Environmental Services (HES) is providing this response to the Supporters Alliance for Environmental Responsibility (SAFER) comment letter on Initial Study and Mitigated Negative Declaration ("IS/MND") prepared for the Hardt and Brier Business Park Project (SCH No. 2023100916), dated December 13, 2023.

Response to Comment 2.1: This comment states that the Supporters Alliance for Environmental Responsibility (SAFER) is writing this letter regarding the Initial Study Mitigated Negative Declaration (IS/MND) for the Hardt and Brier Project. This comment states that they have concluded there is fair argument that the Project may have environmental impacts not analyzed or mitigated in the IS/MND. Therefore, the comment requests that the City of San Bernardino prepare an EIR. The comment also states it has been prepared with the assistance of a wildlife biologist. This comment is introductory in nature and does not raise a specific issue with the adequacy of the IS/MND or raise any other CEQA issue. Therefore, no further response is required or provided.

Response to Comment 2.2: This comment provides a summary of the Project Description. This comment is introductory in nature and does not raise a specific issue with the adequacy of the IS/MND or raise any other CEQA issue. Therefore, no further response is required or provided.

Response to Comment 2.3: This comment provides an overview of the legal background and purposes of CEQA. More specifically, the comment points to case law and definitions on "substantial evidence" and "fair argument". The comment states that under the "fair argument standard, an EIR is required if any substantial evidence in the record indicates that a project may have an adverse environmental effect—even if contrary evidence exists to support the agency's decision. In addition, the comment defines what constitutes an adequate environmental baseline, or setting. The comment is introductory in nature and does not raise a specific issue with the adequacy of the DEIR evaluation or raise any other CEQA issue. Therefore, no further response is required or provided.

Response to Comment 2.4: The comment states that "Dr. Smallwood's conclusions were informed by the site visit of his associate, wildlife biologist Noriko Smallwood" who "detected 27 species of vertebrate wildlife at or adjacent to the Project site, including 5 species with special status." The comment cross references Table 1 found on page 3 of Attachment A, which provides a list of species identified during a site survey completed on November 23, 2023, for the duration of 3.18 hours. As described within the comment and table, the table includes a combined list of species that were observed within the Project site, flying over and passing the Project site, or offsite.

Of the 27 species listed, Table 1 of Attachment A and photograph captions indicated the following:

- 13 species were observed nectaring, socializing, or foraging within the Project site;
- 10 species were observed flying over the Project site or "just off site"; and
- The remaining 4 species did not contain information as to whether they were observed within the Project site or outside of the Project site (European starling, House sparrow, Yellow-rumped warbler, and Botta's pocket gopher).

The Project site is disturbed and isolated, surrounded by developed, urbanized areas on all sides. Dr. Smallwood's study does not include information regarding the specific location of where each species was observed offsite in relation to the Project site. The information provided doesn't pertain to the specific conditions of the Project site or qualify as reliable evidence regarding the habitat of the Project site. Therefore, species observed offsite or whose location was not noted are not considered further throughout the remaining response to comments as present or having the potential for presence on the Project site.

All 13 species observed within the Project site by the commenter are avian species. The California gull is identified as a U.S. Fish and Wildlife Service Bird of Conservation Concern (BCC) and on the Taxa to Watch List (TTW), the Red-tailed hawk is a bird of prey (BOP), and the California horned lark is identified as TTW. None of the statuses indicated (BCC, TTW, or BOP) qualify a species as an official state or federally listed species (candidate, threatened, or endangered). The 10 remaining avian species observed on the Project site by the commenter do not have any special status and are not protected.

It should be noted that while curriculum vitae (cv) is provided for Dr. Kenneth Smallwood, no cv is provided for Noriko Smallwood; therefore, any conclusions made based on her observations do not rise to the level of expert opinion based on the information provided. This comment is informational and does not raise any specific CEQA issues or warrant any revisions to the IS/MND. No further response is warranted.

Response to Comment 2.5: This comment claims that based on database reviews and site visits, the Project site "supports multiple special-status species, and as a result, the site is far richer in special status-species as compared to what is characterized in the IS/MND".

California Code of Resources (CCR) Title 14, Section 15384 defines substantial evidence as "enough relevant information and reasonable inferences from this information that a fair argument can be made to support a conclusion, even though other conclusions might also be reached", additionally "substantial evidence shall include facts, reasonable assumptions predicated upon facts, and expert opinion supported by facts". The databases reviewed by Dr. Smallwood, included as Table 2 of the comment letter, utilized eBird and iNaturalist records. The records obtained from these two sources were then used to determine the alleged potential presence of species within the Project site and vicinity, including special-status species. Conclusions drawn from these databases do not qualify as substantial evidence because they are databases primarily used by amateur birdwatchers, as described below. The scientific standard for biological assessments according to the CDFW Survey and Monitoring Protocols and Guidelines, as well as the State Water Resources Control Board Division of Water Rights Guidance for Biological Surveys and Reports uses the California National Diversity Database (CNDDB) and California Native Plant Society (CNPS). The CNDDB and CNPS are utilized and relied upon by biologists and CDFW as an industry standard. Therefore, field surveys must include a complete list of sensitive species and habitats generated from the CNDDB, CNPS, or other reliable sources to determine sensitive species in the area. Hernandez Environmental Services conducted a literature review of the CNDDB and CNPS for special-status species with the potential to occur on or in the vicinity of the Project site. The iNaturalist and eBird databases are not listed as credible primary databases.

The iNaturalist application includes an automated species identification tool and allows non-expert users to assist each other in identifying organisms from photographs. According to the iNaturalist website, it describes itself as "an online social network of people sharing biodiversity information to help each other learn about nature", with its primary goal being to connect people to nature. Observations of identified species on the iNaturalist application are classified as "Casual", "Needs ID" (needs identification), or "Research Grade" based on the quality of the data provided and the community identification process. The results of the iNaturalist records search for potentially occurring species does not specify which types of observations were used when determining species occurrence potential for the Project site and the results contain erroneous information not based on fact or expert opinion. The findings are not predicated upon facts, or expert opinion supported by facts as required under CCR Title 14, Section 15384, and the data used from the iNaturalist application does not qualify as fair argument.

Similar to iNaturalist, eBird is an application that allows non-expert users to document bird sightings. The eBird website states that eBird "is for everyone interested in birds, regardless of location or previous experience." eBird relies on volunteer reviewers (expert and non-expert) to review records for accuracy. Further, the eBird website discloses that some records could be flagged for inaccuracy months or years after submittal. As such, eBird recorded species sightings are not factually reliable records for determining potentially occurring species for the Project area. The findings are not predicated upon facts, or expert opinion supported by facts as required under CCR Title 14, Section 15384, and the data used from the eBird application does not qualify as fair argument.

As mentioned above, substantial evidence shall include facts, reasonable assumptions predicated upon facts, and expert opinion supported by facts. Argument, speculation, unsubstantiated opinion or narrative, evidence which is clearly erroneous or inaccurate, or evidence of social or economic impacts which do not contribute to or are not caused by physical impacts on the environment does not constitute substantial evidence. The data presented and used by Dr. Smallwood is inaccurate and the assertions made that "the site is far richer in special-status species than is characterized in the IS/MND" constitutes nothing more than speculation and unsubstantiated opinion. This comment does not meet the minimum requirements under CEQA for substantial evidence, does not raise a fair argument, and only amounts to speculation. Therefore, preparation of an EIR is not required and no further response is warranted.

Response to Comment 2.6: This comment erroneously claims the General Biological Assessment (GBA) "no methodological details" and that it did not accurately define the wildlife baseline, and that the IS/MND provided an inaccurate description of the environmental setting. The comment argues that the site survey did not explain the effort or methodology behind the site visit, and that it is therefore difficult to assess the validity of the outcomes.

The field surveys conducted by Hernandez Environmental Services followed industry standard survey methods, which are at the discretion of the qualified biologist conducting the surveys, depending upon the conditions of the site being surveyed. The methodology section of the GBA, found on page 2 of the GBA, includes discussions of the literature review and field survey that provides the basis for the findings of the report. Specifically, the field survey methodology describes the date, time, weather conditions, and methods used to assess the site, including spacing for linear walking transects, how and what types of data were recorded, etc. The site was walked and surveyed for 100 percent coverage. The site consists predominantly of disturbed, ruderal land with sparse non-native vegetation; therefore, no habitat constituent elements for sensitive species would have been required. Very few wildlife species (two bird species) were recorded on the site and documented within the GBA during the Project site survey.

Wildlife movement and corridors were also addressed in the GBA on page 10. Due to the fact that the site is general flat, dominated by disturbed, non-native ruderal vegetation, and is surrounded in all directions

by commercial and industrial uses, the GBA determined that the site lacked functionality as a wildlife corridor which is typically defined by habitat linkages, mountain canyons, or riparian corridors. The comment does not contain any credible information discrediting GBA, requiring changes to the IS/MND, or requiring the preparation of a DEIR. Further, this comment merely speculates the wildlife baseline is inaccurate and does not meet the requirements under CEQA for substantial evidence described in Response to Comment 2.5, does not raise a fair argument, and preparation of an EIR is not required.

Response to Comment 2.7: This comment asserts that the field survey conducted by Noriko Smallwood in November 2023 detected 13.5 times the number of vertebrate wildlife species detected by Hernandez Environmental Services during their Project site visit. Thus, the comment states that the IS/MND inaccurately details the environmental setting and argues that the site survey did not accurately reflect the existing environmental setting of the Project site.

As stated in the above response, the site consists predominantly of disturbed, ruderal land with sparse nonnative vegetation. The environmental setting depicted in the site photos shown in Dr. Smallwood's report is consistent described in the GBA, the difference being that the site was recently mowed prior to the Hernandez Project site visit, versus additional vegetative growth being present during Dr. Smallwood's site visit. As described above in Response 2.4, only 10 of the species observed by the commenter were observed within the Project site. Further, none of the wildlife species identified by Dr. Smallwood are considered state or federal listed rare, threatened, or endangered species. Therefore, the general characterization of the Project site within the GBA is consistent with the findings provided by the commenter: the Project site is disturbed and supports avian species; no special status species were determined to be present within the Project site. The extent of Project surveys conducted and the subsequent findings of the GBA would not change with the inclusion of Dr. Smallwood's species list. The comment does not contain any information requiring changes to the IS/MND or preparation of a DEIR.

Additionally, as described in Response to Comment 2.4, no cv is provided for Noriko Smallwood; therefore, any conclusions made based on her observations do not rise to the level of expert opinion based on the information provided. Therefore, this comment does not meet the requirements under CEQA for substantial evidence, does not raise a fair argument, and preparation of an EIR is not required.

Response to Comment 2.8: This comment states that the IS/MND incompletely and inaccurately characterized the environmental setting by stating that no special-status species were observed during the field investigation conducted by Hernandez Environmental Services. The comment states that field surveys are not designed to detect special-status species, and that the IS/MND misleads readers into believing special-status species are absent without conducting protocol-level detection surveys.

As previously stated, the field surveys conducted by Hernandez Environmental Services followed standard survey protocols and the IS/MND accurately disclosed the findings of the survey without misleading readers. The IS/MND never states that the field survey was used as the determination of special-status species absence. Rather, the IS/MND states that "Based on habitat requirements for specific special-status wildlife species and the availability and quality of habitats needed by each species, the Project site does not provide suitable habitat for any of the special-status wildlife species known to occur in the area" (IS/MND page 60). Hernandez Environmental Services conducted a literature review of the CNDDB and CNPS for special-status species with the potential to occur on or in the vicinity of the Project site, the results of which are shown in the IS/MND Table BIO-1, page 60. Based on the literature review, habitat requirements for special-status species, and the availability and quality of on-site habitats (based on a survey by 2 qualified biologists), it was determined that the Project site does not have the potential to support these species. CDFW and USFWS are the state and federal agencies that administer survey protocols and requirements for various special status species. None of the species identified through literature review for the Project are subject to specific

survey requirements per existing USFWS and CDFW guidance. Therefore, it is at the discretion of the qualified biologist to determine if focused surveys are required and the best practices for determining whether a species has the potential to occur within the biological study area. Thus, it is at the discretion of the qualified biologist to determine if protocol level surveys are required. Due to the absence of suitable habitat (the absence of suitable habitat is discussed on page 6 through 9 of the GBA), in addition to the lack of recorded observations of such species during the GBA site visit, it was determined by the qualified biologist that no protocol-level wildlife species surveys were required.

Therefore, the IS/MND factually defines the environmental setting as described in the GBA from Hernandez Environmental Services. This comment merely speculates that the environmental setting is inaccurate and does not contain any information, facts, or substantial evidence requiring changes to the IS/MND or preparation of a DEIR. No further response is warranted.

Response to Comment 2.9: This comment asserts that the GBA did not accurately assess the special-status bird species at or near the proposed Project site, according to eBird/iNaturalist records, and the IS/MND was therefore inaccurate. The comment states that absence determinations are supportable only after species-specific protocol-level detection surveys have been completed to the standards of the protocols, and the species were nevertheless not detected. The commenter notes that no such surveys have been completed.

As previously stated in response to comment 2.5, iNaturalist and eBird recorded species sightings are not factually reliable records for determining potentially occurring species for the Project area, and do not meet the qualification of substantial evidence supported by facts, reasonable assumptions predicated upon facts, and expert opinion supported by facts as defined by CCR Title 14, Section 15384. The CNDDB, which is brought into question by the commentor, is an inventory of the status and locations of rare plants and animals in California, and observations are field verified by scientists and experts. The CNDDB is utilized and relied upon by biologists and CDFW as an industry standard. Thus, the GBA bases its assessment of special status bird species with the potential to occur on or near the site on facts and expert opinion supported by facts, unlike the eBird and iNaturalist records search.

Further, no state or federal listed rare, threatened, or endangered species were determined to occur on the site according to the commenter's observations. As noted above in Response to Comment 2.4, none of these species are listed species or species requiring focused or protocol surveys per the expert federal and state agencies, USFWS and CDFW. CDFW and USFWS are the state and federal agencies that administer survey protocols and requirements for various special status species. None of the species identified through literature review for the Project are subject to specific survey requirements per existing USFWS and CDFW guidance. Therefore, it is at the discretion of the qualified biologist to determine if focused surveys are required and the best practices for determining whether a species has the potential to occur within the biological study area. Due to the absence of suitable habitat (the absence of suitable habitat is discussed on page 6 through 9 of the GBA), in addition to the lack of recorded observations of such species during the GBA site visit, it was determined by the qualified biologist that no protocol-level species surveys were required.

This comment merely speculates that the GBA inaccurately assessed special status bird species and does not meet the requirements under CEQA for substantial evidence described in Response to Comment 2.5 and does not raise a fair argument. Therefore, the comment does not contain any facts requiring changes to the IS/MND and preparation of an EIR is not required.

Response to Comment 2.10: This comment asserts that the GBA did not accurately assess the special-status bird species at or near the Project site, and that the IS/MND therefore inaccurately analyzes impacts to special status species. The comment specifically refers to Dr. Smallwood's recording of the presence of Cooper's hawk offsite and California horned lark on the Project site.

As indicated in the comment, Cooper's hawk was observed offsite. As described in Comment 2.4, the species observed offsite do not qualify as substantial evidence that the species has the potential to occur on the Project site. Therefore, changes to the IS/MND and supporting GBA would not be required.

The GBA found that the California horned lark was presumed absent from the Project site based upon the lack of suitable habitat (see Response to Comment 2.4). The California horned lark is not listed as an endangered, threatened, or rare species under CDFW or USFW. Rather, they are ranked as State Rank 4 (SR 4), or "Apparently Secure", which are species defined as being at a fairly low risk of extirpation in the state due to an extensive range and/or many populations or occurrences, but with possible cause for some concern as a result of local recent declines, threats, or other factors.

Protections for this species is provided by the federal Migratory Bird Treaty Act and Sections 3503, 3503.5, and 3513 of the California Fish and Game Code which prohibit take of all birds and their active nests. The GBA includes discussions on the protection of migratory nesting birds and measures to avoid impacts to bird species that may be nesting on or adjacent to the site prior to the initiation of Project activities. The IS/MND included MM BIO-1 and MM BIO-2 within the IS/MND consistent with the recommendations of the GBA for consistency with the MBTA. Thus, the GBA and IS/MND accurately address bird species with the potential to occur within the Project site and provided measures to avoid impacts to those species, including California horned lark.

This comment merely speculates that the GBA inaccurately assessed special status bird species and does not meet the requirements under CEQA for substantial evidence described in Response to Comment 2.5, does not raise a fair argument and does not contain any facts requiring changes to the IS/MND and preparation of an EIR is not required.

Response to Comment 2.11: This comment asserts that the GBA did not accurately assess the special-status plant species at or near the proposed Project site, specifically smooth tarplant. Therefore, the comment states that the IS/MND was likely inaccurate in its impact determination.

Smooth tarplant, a CNPS 1B.1 species, was not observed during the GBA field visit. As noted by the comment letter, the survey was not conducted during the species blooming period. In addition, the site appeared to have been recently mowed prior to the GBA field visit. However, due to the CNDDB documentation of the species previously on the site, a focused survey for the species was conducted by Hernandez Environmental during May of 2023, which is the appropriate time of year to identify the species consistent with CDFW reconnaissance survey guidelines. Page 5 of the 2018 CDFW Protocols for Surveying and Evaluating Impacts to Special Status Native Plant Populations and Sensitive Natural Communities suggest multiple visits to the site could be needed to identify particular plant species in diagnosable stages if warranted by the species list. The botanist conducting the survey determined that all species on site were identifiable under the site conditions and that a follow up survey later in the season would be necessary for additional identifications.

Therefore, the GBA and focused survey for smooth tarplant met the standards of the CDFW reconnaissance survey guidelines and the IS/MND accurately and fully analyzed the plant species. Therefore, this comment constitutes nothing more than speculation and unsubstantiated opinion. This comment does not meet the minimum requirements under CEQA for substantial evidence, does not raise a fair argument, and only amounts to speculation. Therefore, preparation of an EIR is not required and no further response is warranted.

Response to Comment 2.12: This comment states that the IS/MND includes flawed analysis of special status species, as smooth tarplant is listed as a 1.B1 CNPS species. The comment states that the IS/MND erroneously claims that smooth tarplant is not state or federally listed as Threatened or Endangered, as CNDDB identifies plant species of 1.B1 rank as rare species, which is one of the three key terms in CEQA that qualifies a

species as a special-status species. The comment claims that smooth tarplant is a special-status species and that destroying 300 individuals of a rare plant species would easily qualify as a significant impact.

Smooth tarplant is not listed by CDFW or USFW as a candidate, endangered, or threatened species (listed species). However, Smooth tarplant is on the Watchlist and is considered rare according to the CNDDB ranking of 1.B.1. The IS/MND and GBA determined that the removal of smooth tarplant did not meet the standard of a potentially significant impact, as threshold a) for Biological Resources within Appendix G of the CEQA guidelines assesses whether biological impacts would qualify as "a substantial adverse effect" to species habitat or populations identified as a candidate, sensitive, or special status species in local or regional plans, policies, or regulations, or by the CDFW or USFW. The GBA and IS/MND recognize Smooth tarplant as a special status species (p. As stated in the IS/MND on page 60, "there are no local or regional protections, policies, or removal requirements for this species. Since smooth tarplant is not listed or protected by a local, state, federal, or any outside agency, and no removal requirements currently exist, determination on the significance of the smooth tarplant individuals identified on the Project site is deferred to the certified biologist".

As described above in Response to Comment 2.6, the GBA determined that the Project site is disturbed, fragmented, and supports degraded habitat quality. Based on habitat requirements for specific specialstatus wildlife species and the availability and quality of habitats needed by each species, the Project site does not provide suitable habitat for any of the special-status wildlife species known to occur in the area. Although smooth tarplant is listed as a rare species under the CNDDB rank of 1.B1, the smooth tarplant population within the Project site is not located within important or significant habitat, thus it is not considered a substantial adverse effect to remove these individuals.

Therefore, the IS/MND and GBA by Hernandez Environmental Services provide a factual analysis of the smooth tarplant individuals and provided substantial evidence as to why removal of the rare species on site does not substantiate an adverse effect. The comment does not meet the minimum requirements under CEQA for substantial evidence, does not raise a fair argument, and only amounts to speculation. Therefore, preparation of an EIR is not required and no further response is warranted.

Response to Comment 2.13: This comment concludes that based on comments 2.6 through 2.12, the GBA and IS/MND fails to adequately evaluate the significance of the impacts to special-status species of wildlife.

As stated previously in Response to Comment 2.6 through 2.12, the field surveys conducted by Hernandez Environmental Services followed industry standard survey methods, which are at the discretion of the qualified biologist conducting the surveys, depending upon the conditions of the site being surveyed. The methodology section, page 2 of the GBA, includes discussions of the literature review and field survey that provides the basis for the findings of the report. The site consists predominantly of disturbed, ruderal land with sparse non-native vegetation. CDFW and USFWS are the state and federal agencies that administer survey protocols and requirements for various special status species. None of the species identified through literature review for the Project are subject to specific survey requirements per existing USFWS and CDFW guidance. Therefore, it is at the discretion of the qualified biologist to determine if focused surveys are required and the best practices for determining whether a species has the potential to occur within the biological study area. Due to the absence of suitable habitat and the lack of recorded observations of state or federal listed rare, threatened, or endangered species during the GBA site visit, it was determined that no protocol-level wildlife species surveys were required.

Very few wildlife species (two bird species) were recorded on the site and documented within the GBA. The bird species identified by the GBA are protected under the federal Migratory Bird Treaty Act. Additionally, Sections 3503, 3503.5, and 3513 of the California Fish and Game Code prohibit the take of all birds and

their active nests. MM BIO-1 and MM BIO-2 were included in the IS/MND, consistent with the MBTA, to require pre-constructing nesting bird surveys.

As detailed in response to comment 2.6 through 2.12, the GBA and IS/MND accurately described the environmental baseline and adequately evaluated impacts to special-status wildlife species. Additionally, the data presented by Dr. Smallwood is inaccurate and does not reflect facts or expert opinion regarding the number of special-status species with the potential to occur in the vicinity of the site. Occurrence records of wildlife species presented by Dr. Smallwood do not meet the requirements under CEQA for substantial evidence, do not raise a fair argument, and only amounts to speculation according to CCR Title 14 Section 15384. Therefore, the comment does not contain any information requiring changes to the IS/MND or preparation of a DEIR.

Response to Comment 2.14: This comment asserts that there are significant impacts that have not been analyzed in the IS/MND and that Dr. Smallwood found that Project-related loss of habitat and lost of breeding capacity would have a potentially significant impact on special status species. This comment is introductory in nature and does not raise a specific issue with the adequacy of the IS/MND. Therefore, no further response is required or provided.

Response to Comment 2.15: This comment asserts that the loss of nesting sites due to Project implementation would be significant.

As described above in response to comment 2.6, the Project site is located within an intensely developed and urbanized setting within the City of San Bernardino. The site is disturbed and surrounded by commercial and industrial development in all directions. The GBA documented two species of bird on the site, one of which is non-native. The wildlife species identified within the GBA are consistent with the environmental setting and habitat quality recorded. The comment asserts that the site supports approximately 14.3 nests per year relying on two studies, one from a Wildlife area and one from a significantly less populated area in central California. The two reference sites include a protected wildlife area and a less fragmented and urbanized site that do not reflect similar conditions as those of the Project site which is dominated by disturbed habitat within a heavily urbanized area isolated from other wildlife habitat areas. Therefore, the comment uses the erroneously generated 14.3 nests per year to infer that the site will generate approximately 47.2 birds per year. Due to the use of reference sites that would inaccurately infer a substantial increase in nesting and breeding compared to the subject site, this argument is biased, unsubstantiated, and does not meet the requirements of CCR Title 24 Section 15384 for fair argument. The GBA identifies mitigation measures, MM BIO-1 and MM BIO-2, that are included to avoid nesting birds and would fully mitigate the potential impacts identified in the IS/MND.

This comment merely speculates that the Project would lead to a loss of nesting sites and does not contain any facts, reasonable assumptions predicated upon facts, or expert opinion supported by facts to substantiate substantial evidence requiring changes to the IS/MND or preparation of a DEIR. No further response is warranted.

Response to Comment 2.16: This comment states that the Project would have a significant impact on wildlife movement.

Wildlife movement and wildlife corridors were addressed in the GBA on page 10, as described in response to Response to Comment 2.6. Due to the fact that the site is general flat, disturbed, dominated by non-native ruderal vegetation, and is surrounded in all directions by commercial and industrial uses, the GBA determined that the site lacked functionality as a wildlife corridor which is typically defined by habitat linkages, mountain canyons, or riparian corridors. The Project site is disturbed, fragmented, and does not support wildlife movement, due to the lack of presence of wildlife as confirmed through the Project site survey.

Two bird species were recorded on the site and documented within the GBA; no other wildlife movement was recorded. As mentioned in the IS/MND on page 62, the Project site was determined to contain areas with shrubs that can be used by nesting songbirds during the nesting bird season of February 1 to September 15. The IS/MND and GBA identify MM BIO-1 and MM BIO-2, consistent with the MBTA, to avoid potential impacts to volant wildlife and nesting songbirds. Implementation of MM BIO-1 and BIO-2 would mitigate impacts to avian species with the potential to occur within the Project site and that rely on the Project site for movement/migration. Thus, the analysis of wildlife movement in the GBA and IS/MND was supported by substantial evidence and adequately mitigated potentially significant impacts to a less than significant level. Finally, the Project Description on page 20 of the IS/MND. Proposed landscaping would include 36-inch and 24-inch box trees, 5-gallon trees, various shrubs and groundcover, which would provide replacement habitat for nesting birds.

This comment merely speculates that the Project would have a significant impact on wildlife movement and does not contain any facts, reasonable assumptions predicated upon facts, or expert opinion supported by facts that rise to the level of substantial evidence requiring changes to the IS/MND or preparation of a DEIR. No further response is warranted.

Response to Comment 2.17: This comment further asserts that wildlife movement was not adequately addressed in the GBA.

As described in Response to Comment 2.16 above., the site was walked for 100 percent coverage, as stated in the GBA. The site is flat, disturbed, and surrounded by commercial and industrial developments. A limited number of wildlife was recorded on the site, consistent with the existing site conditions and disturbed and degraded habitat quality, and no wildlife movement was evident or observed. Thus, it was accurately determined, based on expert opinion and facts, that the proposed Project would not interfere substantially with the movement of any native resident or migratory fish or wildlife species due to the lack of wildlife. Additionally, the Project would include planting of landscape trees and shrubs throughout the Project site that would provide additional habitat for migratory and nesting birds identified as having potential presence on the Project site.

This comment merely speculates that the Project does not adequately address wildlife movement and does not contain any facts, reasonable assumptions predicated upon facts, or expert opinion supported by facts to substantiate substantial evidence requiring changes to the IS/MND or preparation of a DEIR. No further response is warranted.

Response to Comment 2.18: This comment further asserts that wildlife movement was not adequately addressed in the GBA.

As described above in Response to Comment 2.16 and 2.17 above, the GBA and IS/MND adequately analyzed the site for potential wildlife movement. The site was walked and surveyed for 100 percent coverage and was observed for its potential to be used for wildlife movement. Based on the observations conducted as part of the field survey and through literature review, it was determined that the site consists of disturbed and degraded habitat quality, contained a limited number of wildlife, and is thus not conducive to wildlife movement potential. Additionally, the Project would include planting of landscape trees and shrubs throughout the Project site that would provide additional habitat for migratory and nesting birds identified as having potential presence on the Project site.

As described in Response to Comment 2.16 and 2.17, this comment is speculative and does not contain any information requiring changes to the IS/MND or preparation of a DEIR.

Response to Comment 2.19: This comment asserts that impacts to wildlife due to Project traffic generation were not adequately addressed. The comment claims that based on the predicted annual VMT of the proposed Project, it would result in 915 wildlife fatalities per year. The comment concludes that given the predicted level of Project-generated traffic-caused mortality and the lack of any proposed mitigation, impacts would be potentially significant.

As described in Response to Comment 2.4, the Project site is located within a heavily urbanized area, surrounded by existing commercial and industrial development. The GBA found that no state or federal listed rare, threatened, or endangered species were determined to have the potential to occur on the site. Further, a limited number of wildlife (two bird species) were recorded on the site and no wildlife movement was evident. As described in Response to Comment 2.7, the general characterization of the Project site within the GBA is consistent with the findings provided by the commenter: the Project site is disturbed and supports avian species. Avian species, as opposed to other vertebrate species, are unlikely to be involved in traffic related mortality. Additionally, as specified in the IS/MND on page 134, the Project site would be fully located within a Transit Priority Area (TPA). The adjacent roadways of Hardt Street and East Brier Drive are already used by adjacent development and the addition of traffic from implementation of the proposed Project site or adjacent roadways for movement, and the prediction that traffic related mortality would occur due to implementation of the proposed Project is mere speculation and narrative.

In addition, increased traffic generation, as well as increased traffic related wildlife mortality, associated with implementation of the Project would be considered an indirect physical change in the environment, consistent with the definition provided under CEQA Guidelines Section 15064 (2). As stated in CEQA Guidelines Section 15064 (3), "An indirect physical change is to be considered only if that change is a reasonably foreseeable impact which may be caused by the project. A change which is speculative or unlikely to occur is not reasonably foreseeable". Furthermore, vehicle related fatalities of common wildlife species is not a CEQA impact threshold. No substantial evidence is provided that significant fatalities currently exist within the vicinity of the Project site or that the Project would result in, or contribute to, significant vehicle fatalities of common or protected wildlife species. Therefore, there are no anticipated significant impacts due to an indirect physical change to the environment as traffic related mortality is not a reasonably foreseeable impact and is speculative.

Furthermore, as described in Response to Comment 2.19 above and defined in CCR Title 14, Section 15126.4 "Mitigation measures are not required for effects which are not found to be significant". The proposed Project does not result in significant effect to wildlife mortality due project-generated automobile traffic. Furthermore, in *Dolan v. City of Tigard*,512 U.S. 374 (1994) the Court held that there must be an "essential nexus" between a legitimate state interest and the actual conditions of the permit being issued. Additionally, according to Cal. Code Regs. tit. 14 § 15126.4 "the mitigation measure must be "roughly proportional" to the impacts of the project". The compensatory mitigation listed in the comment letter does not provide a nexus between potential impacts and proposed mitigation measures and is not roughly proportional to the Project impacts identified in the comment letter.

Therefore, the prediction of an increase of 915 wildlife mortalities per year due to implementation of the proposed Project does not rise to substantial evidence, as described in Response to Comment 2.5, and is not required to be analyzed or mitigated as part of the IS/MND. The comment does not contain any information requiring changes to the IS/MND or preparation of a DEIR. No further response is warranted.

Response to Comment 2.20: This comment concludes that based on the substantial evidence of a fair argument, as described in comment 2.19, the IS/MND fails to recognize at all this potential significant impact of the Project. Thus, an EIR must be prepared to assess impacts due to traffic related wildlife mortality and

to identify appropriate mitigation. The commenters' concerns were addressed above in Response to Comment 2.19. The comment does not contain any information requiring changes to the IS/MND or preparation of a DEIR, and no further response is warranted.

Response to Comment 2.21: This comment states that the IS/MND presented flawed analysis for cumulative impacts, specifically regarding traffic related wildlife mortality. This comment states that ongoing development in the city needs to be examined for its contributions to habitat fragmentation and how this fragmentation is affecting wildlife movement in the region. The comment also states that the IS/MND needs to examine City-wide annual VMT and to what degree this VMT is contributing to wildlife-vehicle collision mortality.

As described in Response to Comment 2.4, the Project site is disturbed and isolated, surrounded by developed, urbanized areas on all sides. The Project site is not located near any open space areas, wildlife areas, or protected habitat. The Project site is also not located in an area of regional importance to biological resources. The cumulative analysis within the IS/MND, Page 149, determined that the Project would not result in impacts that would be cumulatively considerable when evaluated with the impacts of other current projects, or the effects of probable future projects. As the site is surrounded completely by development and there are no open space or vacant sites near the Project, there are no potential Projects to consider when determining the cumulative setting for biological resources. Additionally, as described above in Response to Comment 2.19, there are no anticipated impacts due to traffic related wildlife mortality.

Traffic related wildlife mortality is not a reasonably foreseeable impact and is mere speculation, thus no cumulative discussion of traffic related wildlife mortality would be required. The comment does not contain a fair argument requiring the preparation of an EIR.

Response to Comment 2.22: This comment states that Mitigation Measure BIO-1 and BIO-2 are not sufficient to reduce impacts to a less than significant level. The comment states that based on prior survey efforts performed by Dr. Smallwood, ground nesters are difficult to locate and that the preconstruction nesting bird surveys (MM BIO-1) provide unsubstantiated evidence that preconstruction surveys would reduce impacts to a less than significant level in the IS/MND. Specifically, the commenter notes that the Project does not adequately mitigate impacts to ground-nesting birds. Additionally, the comment states that MM BIO-2 is subjective as it allows a single individual to determine the buffer area for any given species and is therefore unenforceable. The commenter asserts that an EIR should be prepared to detail how the results of preconstruction surveys will be reported.

MM BIO-1 and BIO-2 recommend pre-construction nesting bird surveys and buffers in order to avoid and minimize impacts to nesting birds. The commenter fails to recognize the inclusion of MM BIO-2 to mitigate impacts to ground nesting birds. Although pre-construction surveys may not identify all ground nests prior to construction, MM BIO-2 has been included to ensure that ground nests encountered during construction are surveyed prior to disturbance and protected in place.

Additionally, the buffer area is not a subjective and unenforceable measure. As it states in the IS/MND, MM BIO-1 enforces that "At a minimum, construction activities will stay outside of a 300-foot buffer around the active nests" (page 63). According to CDFW's Conservation Measures for Biological Resources, factors to be considered when determining buffer size should include: the presence of natural buffers provided by vegetation or topography; nest height; locations of foraging territory; and baseline levels of noise and human activity. For raptor species, the buffer is to be expanded to 500 feet. Therefore, the measure allows discretion to the qualified biologist to increase the buffer size, if deemed appropriate after considering the relevant factors as listed above. Buffer areas would be fenced off by a qualified biologist to indicate the

appropriate distance around any nests that are found to ensure nests are not disturbed. The results of the preconstruction nesting bird surveys (MM BIO-1) and nesting bird buffer (MM BIO-2) would be reported to the City of San Bernardino Planning Division, as ensured through the Mitigation Monitoring and Reporting Program (Chapter 4, page 4).

Therefore, the IS/MND provides ample evidence that MM BIO-1 and MM BIO-2 would mitigate all potential impacts to nesting birds, as protected by the MBTA, to a less than significant level. The comment does not contain any information requiring changes to the IS/MND. No further response is warranted. The comment does not contain a fair argument requiring the preparation of an EIR.

Response to Comment 2.23: This comment states that additional mitigation measures are needed in order to reduce impacts to biological resources on the Project site. The recommended mitigation includes measures to address road mortality, fund wildlife rehabilitation facilities, and to include native plants in landscaping. Therefore, the comment states a DEIR should be prepared.

As defined in CCR Title 14, Section 15126.4 "Mitigation measures are not required for effects which are not found to be significant". As explained in Response to Comments 2.21 through 2.23, the proposed Project does not result in significant effects to wildlife mortality due project-generated automobile traffic. Furthermore, in *Dolan v. City of Tigard*,512 U.S. 374 (1994) the Court held that there must be an "essential nexus" between a legitimate state interest and the actual conditions of the permit being issued. Additionally, according to Cal. Code Regs. tit. 14 § 15126.4 "the mitigation measure must be "roughly proportional" to the impacts of the project". The compensatory mitigation listed in the comment letter does not provide a nexus between impacts and proposed mitigation measures and is not roughly proportional to the Project impacts. Mitigation Measures BIO-1 and BIO-2 adequately and accurately mitigate the Project's potential impacts to nesting and migratory birds, including ground nesting birds. As discussed above, additional potentially significant impacts were not identified through the GBA or IS/MND analysis. Therefore, the inclusion of further mitigation measures would not be required.

This comment merely speculates that the Project does not adequately address impacts to biological resources and does not contain any facts, reasonable assumptions predicated upon facts, or expert opinion supported by facts to substantiate substantial evidence requiring changes to the IS/MND or preparation of a DEIR. No further response is warranted.

Response to Comment 2.24: This comment concludes the comment letter and states that the IS/MND should be withdrawn and an EIR should be prepared and circulated for public review and comment in accordance with CEQA. The comment is conclusory in nature and does not raise a specific issue with the adequacy of the DEIR evaluation. The commenters' concerns were addressed above in Responses 2.1 through 2.24.

2b.1

2b.2

Comment Letter 2b: Shawn Smallwood dated December 13, 2023.

Shawn Smallwood, PhD 3108 Finch Street Davis, CA 95616

City of San Bernadino Planning Department 290 N D St. San Bernardino, CA 92401

6 December 2023

RE: Hardt and Brier Business Park Project

To Whom It May Concern,

I write to comment on potential impacts to biological resources that could result from the proposed Hardt and Brier Business Park Project, which I understand would add 81,210 square feet of floor space in five new speculative commercial buildings up to 40 feet tall on 5.81 acres located adjacent to Hardt Street and East Brier Drive. I comment on the analyses of impacts to biological resources in the IS/MND and in Hernandez Environmental Services (2023).

My qualifications for preparing expert comments are the following. I hold a Ph.D. degree in Ecology from University of California at Davis, where I also worked as a postgraduate researcher in the Department of Agronomy and Range Sciences. My research has been on animal density and distribution, habitat selection, wildlife interactions with the anthrosphere, and conservation of rare and endangered species. I authored many papers on these and other topics. I served as Chair of the Conservation Affairs Committee for The Wildlife Society – Western Section. I am a member of The Wildlife Society and Raptor Research Foundation, and I've lectured part-time at California State University, Sacramento. I was Associate Editor of wildlife biology's premier scientific journal, The Journal of Wildlife Management, as well as of Biological Conservation, and I was on the Editorial Board of Environmental Management. I have performed wildlife surveys in California for thirty-seven years. My CV is attached.

SITE VISIT

On my behalf, Noriko Smallwood, a wildlife biologist with a Master's Degree from California State University Los Angeles, visited the site of the proposed project for 3.18 hours from 06:43 to 09:54 hours on 23 November 2023. She walked the site's perimeter, stopping to scan for wildlife with use of binoculars. Noriko recorded all species of vertebrate wildlife she detected, including those whose members flew over the site or were seen nearby, off the site. Animals of uncertain species identity were either omitted or, if possible, recorded to the Genus or higher taxonomic level.

Conditions were mostly cloudy with 3 mph southeast wind and temperatures of $54-64^{\circ}$ F. The site has been previously disturbed, and at the time of the survey was covered by annual grass and scattered shrubs, some of which have been recently driven over and smashed (Photos 1-3).



Photos 1–3. Views of the project site, 23 November 2023. Photos by Noriko Smallwood.

Noriko detected 27 species of vertebrate wildlife at or adjacent to the project site, including 5 species with special status (Table 1). Noriko saw California horned lark (Photo 4), California gull (Photo 5), red-tailed hawk (Photos 6-9), lesser goldfinch and house finch (Photos 10 and 11), Nuttall's woodpecker and northern flicker (Photos 12 and 13), western meadowlark (Photos 14-16), black phoebe and white-crowned sparrow (Photos 17 and 18), northern mockingbird and Cassin's kingbird (Photos 19 and 20), Anna's hummingbird and California towhee (Photos 21 and 22), Eurasian collared-dove and Canada goose (Photos 23 and 24), common raven (Photos 25-27), among the other

City of San Bernardino Final MND February 2024 2b.2 Cont. species listed in Table 1. The site also supports pollinating insects (Photos 28 and 29) and many other types of biological organisms.

Noriko Smallwood certifies that the foregoing and following survey results are true and accurately reported.

Norko Smellard Noriko Smallwood

Table 1. Species of wildl	ife Noriko observed during 3.	18 hours of su	rvey on 23 November 2023.	
Common name	Species name	Status ¹	Notes	
Canada goose	Branta canadensis		Flew over	
Rock pigeon	Columba livia	Non-native	Flew over	
Eurasian collared-dove	Streptopelia decaocto	Non-native	Flew over	
Mourning dove	Zenaida macroura		Flew over	
Anna's hummingbird	Calypte anna		Nectared, socialized	
California gull	Larus californicus	BCC, TWL	Many flew over	
Cooper's hawk	Accipiter cooperii	TWL, BOP	Hunted just off site	
Red-tailed hawk	Buteo jamaicensis	BOP	Hunted, perched, socialized	
Nuttall's woodpecker	Picoides nuttallii	BCC	In riparian area just off site	
Northern flicker	Colaptes auratus			
Cassin's kingbird	Tyrannus vociferans			
Black phoebe	Sayornis nigricans			
Common raven	Corvus corax		Many, stored nuts, socialized	
California horned lark	Eremophila alpestris actia	TWL	Many, foraged	
Bushtit	Psaltriparus minimus		Foraged	
Bewick's wren	Thryomanes bewickii		Just off site	
Northern mockingbird	Mimus polyglottos			
European starling	Sturnus vulgaris	Non-native		
House sparrow	Passer domesticus	Non-native		
American pipit	Anthus rubescens		Foraged	
House finch	Haemorphous mexicanus		Many, foraged	
Lesser goldfinch	Spinus psaltria		Foraged	
White-crowned sparrow	Zonotrichia leucophrys		Foraged	
California towhee	Melozone crissalis		Foraged just off site	
Western meadowlark	Sturnella neglecta		Many, foraged	
Yellow-rumped warbler	Setophaga coronata			
Botta's pocket gopher			Burrows	

¹ Listed as BCC = U.S. Fish and Wildlife Service Bird of Conservation Concern, TWL = Taxa to Watch List (Shuford and Gardali 2008), and BOP = Birds of Prey (California Fish and Game Code 3503.5).



Photo 4. California horned lark on the project site, 23 November 2023. Photo by Noriko Smallwood.



Photo 5. California gulls flying over the project site, 23 November 2023. Photo by Noriko Smallwood.

2b.2 Cont.

City of San Bernardino Final MND February 2024



2b.2 Cont.

Photos 6 and 7. Red-tailed hawk comfy-footing (left), and hunting (right) on the project site, 23 November 2023. Photos by Noriko Smallwood.



Photos 8 and 9. Red-tailed hawks being harassed by common ravens on the project site, 23 November 2023. Photos by Noriko Smallwood.



2b.2 Cont.

Photos 10 and 11. Lesser goldfinch (left), and house finch (right) foraging on shrubs on the project site, 23 November 2023. Photos by Noriko Smallwood.



Photos 12 and 13. Nuttall's woodpecker (left) and northern flicker (right) just off of the project site, 23 November 2023. Photos by Noriko Smallwood.



2b.2 Cont.

Photos 14, 15, and 16. Western meadowlarks flying over the project site (top), stretching (bottom left), and foraging (bottom right) on the project site, 23 November 2023. Photos by Noriko Smallwood.



Photos 17 and 18. Black phoebe (left), and white-crowned sparrow (right) on the project site, 23 November 2023. Photos by Noriko Smallwood.



Photos 19 and 20. Northern mockingbird (left), and Cassin's kingbird (right) on the project site, 23 November 2023. Photos by Noriko Smallwood.

2b.2 Cont.



Photos 21 and 22. Anna's hummingbird (left), and California towhee (right) just off of the project site, 23 November 2023. Photos by Noriko Smallwood.



Photos 23 and 24. Eurasian collared-dove (left), and Canada goose (right) flying over the project site, 23 November 2023. Photos by Noriko Smallwood.

2b.2

Cont.



Photos 25, 26, and 27. Common ravens on the project site, 23 November 2023. Photos by Noriko Smallwood.

2b.2 Cont.

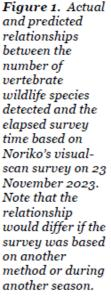


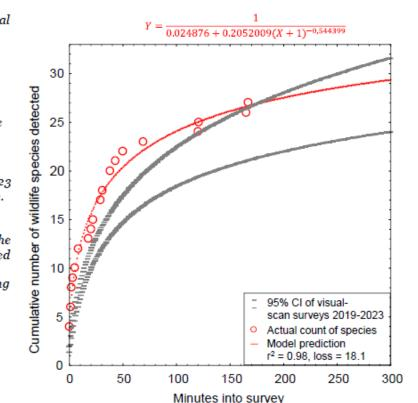
Photo 28. Common sunflower on the project site, 23 November 2023. Photo by Noriko Smallwood.



Photo 29. Honeybees collecting pollen from sacred datura on the project site, 23 November 2023. Photo by Noriko Smallwood.

City of San Bernardino Final MND February 2024 2b.2 Cont. I fit a nonlinear regression model to Noriko's cumulative number of vertebrate species detected with time into her survey to predict the number of species that she would have detected with a longer survey or perhaps with additional biologists available to assist her. The model is a logistic growth model which reaches ab asymptote that corresponds with the maximum number of vertebrate wildlife species that could have been detected during the survey. In this case, the model predicts 40 species of vertebrate wildlife were available to be detected on the morning of the 23rd, which left 13 species undetected during her survey (Figure 1). Unfortunately, I do not know the identities of those 13 species Noriko missed, but the pattern in her data indicates relatively high use of the project site compared to 53 surveys at other sites she and I have completed in the region. Compared to models fit to data I collected from 53 other site in the region between 2019 and 2023, the data from the New Hardt project site mostly exceeded the upper bound of the 95% confidence interval of the rate of accumulated species detections with time into the survey (Figure 1). Importantly, however, the species Noriko did and did not detect on November 23 composed only a fraction of the species that would occur at the project site over the period of a year or longer. This is because many species are seasonal in their occurrence.





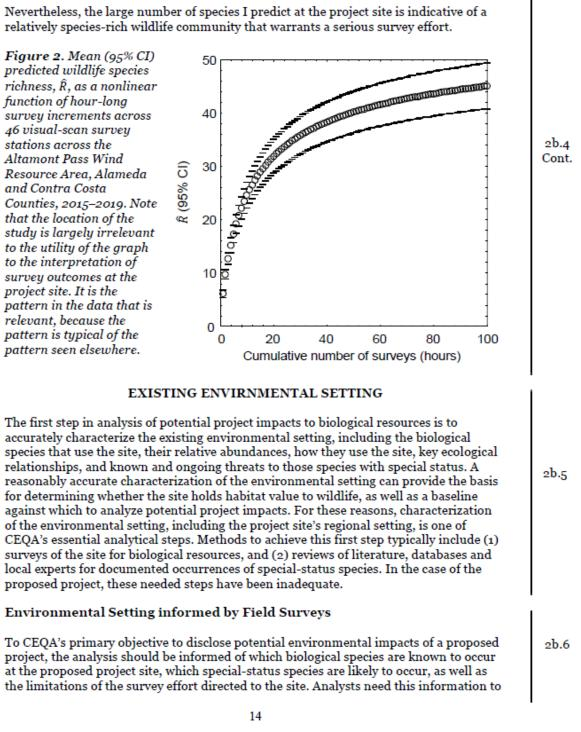
At least a year's worth of surveys would be needed to more accurately report the number of vertebrate species that occur at the project site, but I only have Noriko's one survey. However, by use of an analytical bridge, a modeling effort applied to a large, robust data set from a research site can predict the number of vertebrate wildlife species that likely make use of the site over the longer term. As part of my research, I completed a much larger survey effort across 167 km² of annual grasslands of the Altamont Pass Wind Resource Area, where from 2015 through 2019 I performed 721 1-hour visual-scan surveys, or 721 hours of surveys, at 46 stations. I used binoculars and otherwise the methods were the same as the methods I and other consulting biologists use for surveys at proposed project sites. At each of the 46 survey stations, I tallied new species detected with each sequential survey at that station, and then related the cumulative species detected to the hours (number of surveys, as each survey lasted 1 hour) used to accumulate my counts of species detected. I used combined quadratic and simplex methods of estimation in Statistica to estimate least-squares, best-fit nonlinear models of the number of cumulative species detected regressed on hours of survey (number of surveys) at the station: $\hat{R} = \frac{1}{1/a + b \times (Hours)^c}$, where \hat{R} represented cumulative species richness detected. The coefficients of determination, r², of the models ranged 0.88 to 1.00, with a mean of 0.97 (95% CI: 0.96, 0.98); or in other words, the models were excellent fits to the data.

I projected the predictions of each model to thousands of hours to find predicted asymptotes of wildlife species richness. The mean model-predicted asymptote of species richness was 57 after 11,857 hours of visual-scan surveys among the 46 stations of my research site. I also averaged model predictions of species richness at each incremental increase of number of surveys, i.e., number of hours (Figure 2). On average I would have detected 13.2 species over my first 3.18 hours of surveys at my research site in the Altamont Pass (3.18 hours to match the 3.18 hours Noriko surveyed at the project site), which composed 23.15% of the predicted total number of species I would detect with a much larger survey effort at the research site. Given the example illustrated in Figure 2, the 27 species Noriko detected after her 3.18 hours of survey at the project site likely represented 23.15% of the species to be detected after many more visual-scan surveys over another year or longer. With many more repeat surveys through the year, Noriko would likely detect $\frac{27}{0.2315} = 117$ species of vertebrate wildlife at the site. Assuming Noriko's ratio of special-status to non-special-status species was to hold through the detections of all 117 predicted species, then continued surveys would eventually detect 22 special-status species of vertebrate wildlife.

Because my prediction of 117 species of vertebrate wildlife, including 22 special-status species of vertebrate wildlife, is derived from daytime visual-scan surveys, and would detect few nocturnal mammals such as bats, the true number of species composing the wildlife community of the site must be larger. Noriko's reconnaissance survey should serve only as a starting point toward characterization of the site's wildlife community, but it certainly cannot alone inform of the inventory of species that use the site. More surveys are needed than her one survey to inventory use of the project site by wildlife.

13

City of San Bernardino Final MND February 2024 2b.4



characterize the environmental setting as a basis for opining on, or predicting, potential project impacts to biological resources.

Hernandez Environmental Services (2023) performed a reconnaissance survey of the project site on 5 November 2021 "to document the existing habitat conditions, obtain plant and animal species information, view the surrounding uses, assess the potential for state and federal waters, assess the potential for wildlife movement corridors, and assess for the presence of critical habitat constituent elements." Performing a survey with six objectives must have been a challenge. Surveys for biological resources should include no more than two objectives.

Hernandez Environmental Services' first reported objective is habitat assessment. The most effective methodology for habitat assessment is a survey of sufficient effort to determine whether each potentially occurring species truly occurs at the project site. The presence of a species confirms the existence of habitat of the species. This most effective methodology, if implemented, would simultaneously achieve the first two of the reported survey objectives. The weakness of this approach is that undetected species might truly occur on the site, either because the survey failed to detect the species that was truly present or the habitat was unoccupied at the time of the survey. Each detection of a species provides certainty of the presence of the species' habitat whereas lack of detection provides uncertainty unless a compelling argument can be made for true absence. Given this uncertainty associated with all of the species that were not detected by Hernandez Environmental Services' reconnaissance survey, Hernandez Environmental Services' stated objective of determining presence/absence could not be achieved.

Two biologists from Hernandez Environmental Services walked transects separated by 50 feet, but otherwise no methodological details are reported. There is no report of what time the survey began, nor how long the survey lasted. No checklist is shared of habitat elements that the biologists might have used during their survey. No explanation is provided of whether or how animal behavior data or other evidence contributed to the biologist's assessment of the site for its importance to animal movement. It is therefore difficult to assess survey outcomes relative to survey effort and methods.

Hernandez Environmental Services (2023) reportedly detected only two species of vertebrate wildlife on the project site. These species included rock pigeon and song sparrow. During her survey on my behalf, Noriko did not detect the song sparrows on site, but she did detect 26 species that Hernandez Environmental Services did not. Noriko detected 13.5 times the number of vertebrate wildlife species detected by Hernandez Environmental Services, and she did it at the same time of year and over only 3.18 hours of survey. In fact, within only the first minute of her survey, Noriko detected twice the number of species reportedly detected by Hernandez Environmental Services. Furthermore, Noriko reported that the site was very active with wildlife throughout her survey. She observed large flocks of house finch, western meadowlark, California horned lark, and American pipit, as well as four red-tailed hawks on site, one of which was on site for the entirely of her survey. There were also numerous common ravens on site throughout her survey. Based on Noriko's survey, the existing

2b.6 Cont. environmental setting of the project site is entirely different from the setting characterized by Hernandez Environmental Services (2023). Considering all of the above differences between what Hernandez Environmental Services found and what Noriko found, Hernandez Environmental Services must have been distracted by other survey objectives, or lacked the skill needed to perform the survey. The findings of Hernandez Environmental Services are not credible. 2b.7 Cont. The IS/MND (page 61) reports, "no special-status wildlife species were observed onsite during the field investigation conducted on November 5, 2021." However, whereas this report could be factual, it is misleading to the readers of the IS/MND. Reconnaissance surveys for wildlife are not designed to detect special-status species. Special-status species can be detected during such surveys, as Noriko demonstrated at the project site, but these surveys are not formulated to detected them, nor are there minimum standards to be met in these surveys to support absence determinations. For the latter purpose, protocol-level detection surveys have been formulated by species experts. Hernandez Environmental Services (2023) did not perform any detection surveys. Based on Hernandez Environmental Services (2023), the IS/MND's characterization of the existing environmental setting is therefore incomplete and inaccurate. Environmental Setting informed by Desktop Review The purpose of literature and database review and of consulting with local experts is to inform the field survey, and to augment interpretation of its outcome. Analysts need this information to identify which species are known to have occurred at or near the project site, and to identify which other special-status species could conceivably occur at the site due to geographic range overlap and migration flight paths. Hernandez Environmental Services (2023) did not review eBird (<u>https://eBird.org</u>) or iNaturalist (https://www.inaturalist.org) for documented occurrence records at or near the project site. Instead, Hernandez Environmental Services (2023) queried the California Natural Diversity Data Base (CNDDB) for documented occurrences of special-2b.8 status species within the nearest CNDDB quadrangles. By doing so, Hernandez Environmental Services (2023) and the IS/MND screen out many special-status species from further consideration in the characterization of the wildlife community as part of the existing environmental setting. CNDDB is not designed to support absence determinations or to screen out species from characterization of a site's wildlife community. As noted by CNDDB, "The CNDDB is a positive sighting database. It does not predict where something may be found. We map occurrences only where we have documentation that the species was found at the site. There are many areas of the state where no surveys have been conducted and therefore there is nothing on the map. That does not mean that there are no special status species present." Hernandez Environmental Services (2023) and the IS/MND misuse CNDDB. CNDDB relies entirely on volunteer reporting from biologists who were allowed access to whatever properties they report from. Many properties have never been surveyed by biologists. Many properties have been surveyed, but the survey outcomes never reported

to CNDDB. Many properties have been surveyed multiple times, but not all survey outcomes reported to CNDDB. Furthermore, CNDDB is interested only in the findings of special-status species, which means that species more recently assigned special status will have been reported many fewer times to CNDDB than were species assigned special status since the inception of CNDDB. The lack of many CNDDB records for species recently assigned special status had nothing to do with whether the species' geographic ranges overlapped the project site, but rather more to do with the brief time for records to have accumulated since the species were assigned special status. And because negative findings are not reported to CNDDB, CNDDB cannot provide the basis for estimating occurrence likelihoods, either.	2b.8 Cont.
In my assessment based on database reviews and site visits, 134 special-status species of wildlife are known to occur near enough to the site to warrant analysis of occurrence potential (Table 2). Of these 134 species, 5 (4%) were recorded on or adjacent to the project site, and another 34 (25%) species have been documented within 1.5 miles of the site ('Very close'), another 24 (18%) within 1.5 and 4 miles ('Nearby'), and another 61 (46%) within 4 to 30 miles ('In region'). Nearly half (47%) of the species in Table 2 have been reportedly seen within 4 miles of the project site. The site therefore supports multiple special-status species of wildlife based on proximity of recorded occurrences. The site is far richer in special-status species than is characterized in the IS/MND.	2b.9
Only 43 (32%) of the species in Table 2 are analyzed for occurrence potential in the IS/MND. Of these, the IS/MND concludes that all are "not present," which is another way of saying they are absent. Except for species whose habitat is compellingly absent from the site, absence determinations are inappropriate based on the evidence gathered by Hernandez Environmental Services (2023). Absence determinations are supportable only after species-specific protocol-level detection surveys have been completed to the standards of the protocols, and the species were nevertheless not detected. No such surveys have been completed. It is inappropriate to conclude that a species is absent simply by looking at a site, and it is especially inappropriate to do so for 43 species of wildlife. The findings of Hernandez Environmental Services are not supportable.	2019
Of the special-status species that Hernandez Environmental Services (2023) claim to be absent from the project site, two – Cooper's hawk and California horned lark – were found by Noriko either on site or immediately adjacent to the site. Occurrence records of another 11 supposedly absent special-status species have been reported within only 1.5 miles of the site, and another 9 have been reported within 1.5 and 4 miles of the project site, and another 17 have been reported within 4 and 30 miles of the project site. The findings of Hernandez Environmental Services are not credible.	
Consistent with the pattern of absence determinations applied to wildlife, Hernandez Environmental Services (2023) concludes all special-status plant species are absent, except for smooth tarplant, which is reportedly present. However, the IS/MND reports that Hernandez Environmental Services (2023) had found no special-status plant species during its reconnaissance survey in 2021. The discovery of a CNDDB occurrence record of smooth tarplant on the project site from 2003 prompted a follow-up survey on	2b.10

 20 May 2023, when Hernandez Environmental Services (2023) found 300 individuals of smooth tarplant. The CNDDB record must have been the reason for the follow-up survey and the update of Hernandez Environmental Services's report from 2001 to 2003. As an annual that blooms in spring and summer, the 5 November 2021 reconnaissance survey was the wrong time of year to survey for smooth tarplant, as the follow-up survey demonstrated with the finding of 300 individual plants. Surveying at the right time of year can obviously make a large difference in survey outcome. However, not even the follow-up survey of 20 May 2023 met the minimum standards of the CDFW (2018) reconnaissance survey guidelines for plants. Hernandez Environmental Services (2023) did not perform multiple surveys in the blooming season, nor did it survey a reference site or summarize the qualifications of its survey personnel. Just as the 2021 survey failed to detect smooth tarplant, the 2023 survey was ill-suited for detecting multiple the other potentially-occurring special-status species of plants on the project site. The minimum standards of the CDFW (2018) survey guidelines for plants have not been met. The IS/MND is incomplete and likely inaccurate. 	2b.10 Cont.
The analysis in the IS/MND includes additional flaws on the issue of special-status species of plants. According to the IS/MND (page 60), "Smooth tarplant is ranked as a 1.B1 CNPS species and is not state or federally listed as Threatened or Endangered or listed under Section 670.2, Title 14, of the California Code of Regulations and is thereby not declared to be endangered, threatened (as defined by section 2067 of the Fish and Game Code) or rare (as defined by section 1901 of the Fish and Game Code)." Smooth tarplant is indeed ranked 1.B1, but the last phrase of the statement in the IS/MND is in error. CDDB defines "The plants of Rank 1B" as "rare throughout their range with the majority of them endemic to California." It defines the subscript, ".1" as "Seriously threatened in California (over 80% of occurrences threatened / high degree and immediacy of threat)." The CNDDB ranking of smooth tarplant as 1B.1 meets the CEQA definition of a special-status species, as the ranking identifies the species as rare, which is one of the three key terms in CEQA that qualifies a species as a special-status species.	2b.11
The IS/MND (page 60) next asserts that "removal of the onsite smooth tarplant during Project construction would not constitute as a significant direct or indirect impact through habitat modifications, on any species identified as a candidate, sensitive, or special status, and no mitigation would be required." This assertion pretends that smooth tarplant is not a special-status species, and that its removal would qualify as take only if it is regarded as habitat to some other special-status species. But smooth tarplant is a special-status species. Destroying 300 individuals of a rare plant species would easily qualify as a significant impact.	
Considering the inaccuracies of the IS/MND's characterization of the existing environmental setting, a fair argument can be made for the need to prepare an EIR to appropriately characterize the existing environmental setting. The IS/MND's impact analysis directed to smooth tarplant demonstrates the need for an accurate characterization of the existing environmental setting. The City needs to understand the nature of the biological assets that exist on the project site.	2b.12

City of San Bernardino Final MND February 2024 **Table 2.** Occurrence likelihoods of special-status bird species at or near the proposed project site, according to eBird/iNaturalist records (<u>https://eBird.org, https://www.inaturalist.org</u>) and on-site survey findings, where 'Very close' indicates within 1.5 miles of the site, "nearby" indicates within 1.5 and 4 miles, and "in region" indicates within 4 and 30 miles, and 'in range' means the species' geographic range overlaps the site. Entries in bold font indicate those species detected by Noriko Smallwood during her reconnaissance survey.

Common name	Species name Status ¹		IS/NMD occurrence potentials	Data base records, Site visits
Delhi sands flower-loving fly	Rhaphiomidas terminatus abdominalis	FE	Not present	In region
Monarch	Danaus plexippus	FC		Nearby
Quino checkerspot butterfly	Euphydryas editha quino	FE	Not present	In range
Crotch's bumble bee	Bombus crotchii	CCE	Not present	Nearby
Western spadefoot	Spea hammondii	SSC	Not present	Nearby
Arroyo toad	Anaxyrus californicus	FE, SSC		In region
Western pond turtle	Emys marmorata	SSC	Not present	In region
Blainville's horned lizard	Phrynosoma blainvillii	SSC	Not present	Nearby
Orange-throated whiptail	Aspidoscelis hyperythra	WL	Not present	Nearby
Coastal whiptail	Aspidoscelis tigris stejnegeri	SSC	Not present	Nearby
San Diegan legless lizard	Anniella stebbinsi	SSC	Not present	Very close
California glossy snake	Arizona elegans occidentalis	SSC	Not present	In region
Coast patch-nosed snake	Salvadora hexalepis virgultea	SSC	Not present	In region
Two-striped gartersnake	Thamnophis hammondii	SSC	Not present	In region
South coast gartersnake	Thamnophis sirtalis pop. 1	SSC		In range
Red-diamond rattlesnake	Crotalus ruber	SSC	Not present	Nearby
Fulvous whistling-duck	Dendrocygna bicolor	SSC1		In region
Brant	Branta bernicla	SSC ₂		In region
Cackling goose (Aleutian)	Branta hutchinsii leucopareia	WL		Very close
Redhead	Aythya americana	SSC2		Very close
Western grebe	Aechmophorus occidentalis	BCC		Nearby
Clark's grebe	Aechmophorus clarkii	BCC		Nearby
Western yellow-billed cuckoo	Coccyzus americanus occidentalis	FT, CE, BCC	C, CE, BCC Not present	
Black swift	Cypseloides niger	SSC ₃ , BCC		
Vaux's swift	Chaetura vauxi	SSC ₂ , BCC		Very close

Common name	Species name	Status	IS/NMD occurrence potentials	Data base records, Site visits	
Costa's hummingbird	Calypte costae	Calypte costae BCC		Very close	
Rufous hummingbird	Selasphorus rufus	BCC		Very close	
Allen's hummingbird	Selasphorus sasin	BCC		Very close	
American avocet ²	Recurvirostra americana	BCC		Very close	
Mountain plover	Charadrius montanus	SSC2, BCC		In region	
Snowy plover	Charadrius nivosus	BCC		In region	
Whimbrel ²	Numenius phaeopus	BCC		In region	
Long-billed curlew	Numenius americanus	WL		In region	
Marbled godwit	Limosa fedoa	BCC		In region	
Red knot (Pacific)	Calidris canutus	BCC		In region	
Short-billed dowitcher	Limnodromus griseus	BCC		In region	
Willet	Tringa semipalmata	BCC		In region	
Laughing gull	Leucophaeus atricilla	WL		In region	
Heermann's gull	Larus heermanni	BCC		In region	
Western gull	Larus occidentalis	BCC		In region	
California gull	Larus californicus	BCC, WL		On site	
California least tern	Sternula antillarum browni	FE, CE, FP		In region	
Gull-billed tern	Gelochelidon nilotica	BCC, SSC ₃		In region	
Black tern	Chlidonias niger	SSC2, BCC		In region	
Elegant tern	Thalasseus elegans	BCC, WL		In region	
Black skimmer	Rynchops niger	BCC, SSC3		In region	
Common loon	Gavia immer	SSC		In region	
Double-crested cormorant	Phalacrocorax auritus	WL		Very close	
American white pelican	Pelacanus erythrorhynchos	SSC1, BCC		Very close	
California brown pelican	Pelecanus occidentalis californicus	FP		In region	
Least bittern	Ixobrychus exilis	SSC2		In region	
White-faced ibis	Plegadis chihi	WL			
Turkey vulture	Cathartes aura	BOP			
Osprey	Pandion haliaetus	WL, BOP		Very close	
White-tailed kite	Elanus luecurus			Nearby	

Common name	Species name	Status ¹	IS/NMD occurrence potentials	Data base records, Site visits	
Golden eagle	Aquila chrysaetos	BGEPA, CFP, BOP, WL		Nearby	
Northern harrier	Circus cyaneus	BCC, SSC ₃ , BOP		Very close	
Sharp-shinned hawk	Accipiter striatus	WL, BOP		Very close	
Cooper's hawk	Accipiter cooperii	WL, BOP	Not present	Just off site	
Bald eagle	Haliaeetus leucocephalus	CE, BGEPA	Not present	In region	
Red-shouldered hawk	Buteo lineatus	BOP		Very close	
Swainson's hawk	Buteo swainsoni	CT, BOP	Not present	Very close	
Red-tailed hawk	Buteo jamaicensis	BOP		On site	
Ferruginous hawk	Buteo regalis	WL, BOP	Not present	Very close	
Zone-tailed hawk	Buteo albonotatus	BOP		In region	
Harris' hawk	Parabuteo unicinctus	WL, BOP		In region	
Rough-legged hawk	Buteo lagopus	BOP		In region	
Barn owl	Tyto alba	BOP		Nearby	
Western screech-owl	Megascops kennicotti	BOP		Nearby	
Great horned owl	Bubo virginianus	BOP		Very close	
Burrowing owl	Athene cunicularia	BCC, SSC2, BOP	Not present	Very close	
Long-eared owl	Asio otus	BCC, SSC ₃ , BOP		In region	
Short-eared owl	Asia flammeus	BCC, SSC ₃ , BOP		In region	
Lewis's woodpecker	Melanerpes lewis	BCC		Nearby	
Nuttall's woodpecker	Picoides nuttallii	BCC		Just off site	
American kestrel	Falco sparverius	BOP		Very close	
Merlin	Falco columbarius	WL, BOP	Not present	Very close	
Peregrine falcon	Falco peregrinus	BOP		Very close	
Prairie falcon	Falco mexicanus WL, BOP			Very close	
Olive-sided flycatcher	Contopus cooperi	BCC, SSC2		Very close	
Willow flycatcher	Empidonax trailii	CE		Very close	
Southwestern willow flycatcher	Empidonax traillii extimus			In region	
Vermilion flycatcher	Pyrocephalus rubinus	SSC2		Nearby	
Least Bell's vireo	Vireo bellii pusillus	FE, CE	Not present	Very close	

Common name	Species name	Status ¹	IS/NMD occurrence potentials	Data base records, Site visits	
Loggerhead shrike	Lanius ludovicianus	SSC2 Not present		Very close	
Oak titmouse	Baeolophus inornatus	BCC		Nearby	
California horned lark	Eremophila alpestris actia	WL	Not present	On site	
Bank swallow	Riparia riparia	CT		Nearby	
Purple martin	Progne subis	SSC2		In region	
Wrentit	Chamaea fasciata	BCC		Very close	
California gnatcatcher	Polioptila c. californica	FT, SSC2	Not present	Nearby	
California thrasher	Toxostoma redivivum	BCC		Very close	
Cassin's finch	Haemorhous cassinii	BCC		In region	
Lawrence's goldfinch	Spinus lawrencei	BCC	Not present	Very close	
Grasshopper sparrow	Ammodramus savannarum	SSC2		In region	
Black-chinned sparrow	Spizella atrogularis	BCC		Nearby	
Gray-headed junco	Junco hyemalis caniceps	WL		Nearby	
Bell's sparrow	Amphispiza b. belli	WL	Not present	Nearby	
Southern California rufous-crowned sparrow	Aimophila ruficeps canescens WL Not present		Nearby		
Yellow-breasted chat	Icteria virens	SSC ₃	Not present	Very close	
Yellow-headed blackbird	Xanthocephalus xanthocephalus	SSC3			
Bullock's oriole	Icterus bullockii	BCC		Very close	
Tricolored blackbird	Agelaius tricolor	CT, BCC, SSC1	Not present	Very close	
Lucy's warbler	Leiothlypis luciae	SSC ₃ , BCC	-	In region	
Virginia's warbler	Leiothlypis virginiae	WL, BCC			
Yellow warbler	Setophaga petechia	SSC2	Not present	Very close	
Summer tanager	Piranga rubra			In region	
Pallid bat	Antrozous pallidus SSC, WBWG:H Not present		In region		
Townsend's big-eared bat	Corynorhinus townsendii			In region	
Canyon bat	Parastrellus hesperus	WBWG:L			
Big brown bat	Episticus fuscus	WBWG:L		In region	
Silver-haired bat	Lasionycteris noctivagans	WBWG:M		In region	
Spotted bat	Euderma maculatum	SSC, WBWG:H		In range	

Common name	Species name	Status	IS/NMD occurrence potentials	Data base records, Site visits
Hoary bat	Lasiurus cinereus	WBWG:M		In region
Western yellow bat	Lasiurus xanthinus	SSC, WBWG:H	Not present	In region
Western small-footed myotis	Myotis cililabrum	WBWG:M		In range
Miller's myotis	Myotis evotis	WBWG:M		In region
Little brown myotis	Myotis lucifugus	WBWG:M		In range
Fringed myotis	Myotis thysanodes	WBWG:H		In range
Long-legged myotis	Myotis volans	WBWG:H		In range
Yuma myotis	Myotis yumanensis	WBWG:LM		In region
California myotis	Myotis californicus	WBWG:L		In region
Western mastiff bat	Eumops perotis	SSC, WBWG:H	Not present	In range
Mexican free-tailed bat	Tadarida brasiliensis			In region
San Diego black-tailed jackrabbit	Lepus californicus bennettii	Lepus californicus bennettii SSC Not present		In region
Northwestern San Diego pocket mouse	Chaetodipus fallax fallax	Chaetodipus fallax fallax SSC Not present		In region
Pallid San Diego pocket mouse	Chaetodipus fallax pallidus	SSC	Not present	In range
San Bernardino kangaroo rat	Dipodomys merriami parvus	Dipodomys merriami parvus FE, CCE, SSC Not present		In region
Stephens' kangaroo rat	Dipodomys stephensi			In region
Los Angeles pocket mouse	Perognathus longimembris brevinasus SSC Not present		In region	
San Diego desert woodrat	Neotoma lepida intermedia SSC Not present		In region	
Ringtail	Bassariscus astutus CFP		In region	
Southern grasshopper mouse	Onychomys torridus ramona			In range
American badger	Taxidea taxus SSC Not present		Not present	In region

¹ Listed as FC, FT or FE = federal candidate, threatened or endangered, BCC = U.S. Fish and Wildlife Service Bird of Conservation Concern, CCT, CCE, CT or CE = California Candidate threatened or endangered, or California threatened or endangered, CFP = California Fully Protected (California Fish and Game Code 3511), SSC = California Species of Special Concern, SSC1, SSC2 and SSC3 = Bird Species of Special Concern priorities 1, 2 and 3, respectively (Shuford and Gardali 2008), WL = Taxa to Watch List (Shuford and Gardali 2008), and BOP = Birds of Prey (CFG Code 3503.5), and WBWG = Western Bat Working Group with priority rankings, of low (L), moderate (M), and high (H).

POTENTIAL BIOLOGICAL IMPACTS

An impacts analysis should consider whether and how a proposed project would affect members of a species, larger demographic units of the species, the whole of a species, and ecological communities. The accuracy of this analysis depends on an accurate characterization of the existing environmental setting. In the case of the proposed project, the existing environmental setting has not been accurately characterized, and several important types of potential project impacts have been inadequately analyzed. These types of impacts include habitat loss, interference with wildlife movement, and wildlife-automobile collision mortality.

HABITAT LOSS

Habitat loss results in a reduced productive capacity of affected wildlife species, but the General Biological Assessment makes no attempt to estimate this lost capacity for any of the wildlife species potentially affected. In the case of birds, two methods exist for estimating the loss of productive capacity that would be caused by the project. One method would involve surveys to count the number of bird nests and chicks produced. The alternative method would be to infer productive capacity from estimates of total nest density elsewhere.

Because the project is located within an area that has undergone severe habitat fragmentation, the habitat that remains in fragmented patches probably no longer supports its original productive capacity of wildlife (Smallwood 2015). However, several studies have estimated total avian nest density at locations that had likewise been highly fragmented. Two study sites in grassland/wetland/woodland complexes within agricultural matrices had total bird nesting densities of 32.8 and 35.8 nests per acre (Young 1948, Yahner 1982) for an average 34.3 nests per acre. To acquire a total nest density closer to conditions in California, I surveyed a 12.74-acre site in Rancho Cordova 30 times from March through the first half of August. The Rancho Cordova site was surrounded on three sides by residential developments, so was also a habitat fragment. Total nest density of birds on this site was 2.12 nests per acre on the portion of the study area that was composed of annual grassland with a scattering of trees and after omitting all the nests that were in trees (leaving only ground nests). On 4.29 acres of grassland in the San Jacinto Wildlife Area, Noriko tabulated 2.79 bird nests/acre last spring. Applying the mean total nest density between our two survey efforts to the 5.81 acres of the project site, I predict the project site supports 14.3 bird nests/year.

The loss of 14.3 nest sites of birds would qualify as a significant project impact that has not been quantitatively addressed in the IS/MND. But the impact would not end with the immediate loss of nest sites as nest substrate is removed and foraging grounds graded in preparation for impervious surfaces. The reproductive capacity of the site would be lost. The average number of fledglings per nest in Young's (1948) study was 2.9. Assuming Young's (1948) study site typifies bird productivity, the project would prevent the production of 41.5 fledglings per year. Assuming an average bird generation time of 5 years, the lost capacity of both breeders and annual fledgling production can be estimated from an equation in Smallwood (2022): {(nests/year × chicks/nest ×

City of San Bernardino Final MND February 2024 2b.13

2b.14

number of years) + (2 adults/nest × nests/year) × (number of years ÷ years/generation)} ÷ (number of years) = 47.2 birds per year denied to California. At 2b.14 least a fair argument can be made for the need to prepare an EIR to appropriately Cont. analyze the project's impacts to wildlife caused by habitat loss and habitat fragmentation. INTERFERENCE WITH WILDLIFE MOVEMENT One of CEQA's principal concerns regarding potential project impacts is whether a proposed project would interfere with wildlife movement in the region. Unfortunately, the IS/MND's analysis of whether the project would interfere with wildlife movement in the region is flawed and misleading. According to Hernandez Environmental Services (2023:10), "Usually, mountain canyons or riparian corridors are used by wildlife as corridors. The project site is flat and surrounded by urban development. No wildlife movement corridors were found to be present on the project site." However, these conclusions lack supporting evidence. Hernandez Environmental Services (2023) reports no survey methodology designed to determine whether wildlife rely on the site for movement in the region. There was no sampling regime and there was no program of observation to record wildlife movement patterns, nor to quantify them or to 2b.15 qualitatively assess them. Based on what is reported, Hernandez Environmental Services (2023) did not record or measure wildlife movement in any way. The conclusions of Hernandez Environmental Services (2023) and the IS/MND regarding wildlife movement on the project site are speculative and conclusory. Furthermore, whether the site includes or is within a wildlife movement corridor is not the only consideration when it comes to the standard CEQA Checklist question of whether the project would interfere with wildlife movement in the region. The primary phrase of the CEQA standard goes to wildlife movement regardless of whether the movement is channeled by a corridor. In fact, a site such as the project site is critically important for wildlife movement because it composes an increasingly diminishing area of open space within a growing expanse of anthropogenic uses, forcing more species of volant wildlife to use the site for stopover and staging during migration, dispersal, and home range patrol (Warnock 2010, Taylor et al. 2011, Runge et al. 2014). The project, due to its elimination of at least 5.81 acres of vegetation cover and due to its insertion of 5 new buildings into the aerospace used by birds, bats and butterflies. would cut wildlife off from one of the last remaining stopover and staging opportunities in the project area, forcing volant wildlife to travel even farther between remaining stopover sites. This impact would be significant, and as the project is currently proposed, it would be unmitigated. TRAFFIC IMPACTS TO WILDLIFE

Project-generated traffic would endanger wildlife that must, for various reasons, cross roads used by the project's traffic to get to and from the project site (Photos 30-32), including along roads far from the project footprint. Vehicle collisions have accounted for the deaths of many thousands of amphibian, reptile, mammal, bird, and arthropod fauna, and the impacts have often been found to be significant at the population level

2b.16

(Forman et al. 2003). Across North America traffic impacts have taken devastating tolls on wildlife (Forman et al. 2003). In Canada, 3,562 birds were estimated killed per 100 km of road per year (Bishop and Brogan 2013), and the US estimate of avian mortality on roads is 2,200 to 8,405 deaths per 100 km per year, or 89 million to 340 million total per year (Loss et al. 2014). Local impacts can be more intense than nationally.

The nearest study of traffic-caused wildlife mortality was performed along a 2.5-mile stretch of Vasco Road in Contra Costa County, California. Fatality searches in this study found 1,275 carcasses of 49 species of mammals, birds, amphibians and reptiles over 15 months of searches (Mendelsohn et al. 2009). This fatality number needs to be adjusted for the proportion of fatalities that were not found due to scavenger removal and searcher error. This adjustment is typically made by placing carcasses for searchers to find (or not find) during their routine periodic fatality searches. This step was not taken at Vasco Road (Mendelsohn et al. 2009), but it was taken as part of another study next to Vasco Road (Brown et al. 2016). Brown et al.'s (2016) adjustment factors for carcass persistence resembled those of Santos et al. (2011). Also applying searcher detection rates from Brown et al. (2016), the adjusted total number of fatalities was estimated at 12,187 animals killed by traffic on the road. This fatality number over 1.25 years and 2.5 miles of road translates to 3,900 wild animals per mile per year. In terms comparable to the national estimates, the estimates from the Mendelsohn et al. (2009) study would translate to 243,740 animals killed per 100 km of road per year, or 29 times that of Loss et al.'s (2014) upper bound estimate and 68 times the Canadian estimate. An analysis is needed of whether increased traffic generated by the project site would similarly result in local impacts on wildlife.

Photo 30. A Gambel's quail dashes across a road on 3 April 2021. Such road crossings are usually successful, but too often prove fatal to the animal. Photo by Noriko Smallwood.



2b.16 Cont.

Photo 31. Mourning dove killed by vehicle on a California road. Photo by Noriko Smallwood, 21 June 2020.





Photo 32 Raccoon killed on Road 31 just east of Highway 505 in Solano County. Photo taken on 10 November 2018.

2b.16 Cont.

For wildlife vulnerable to front-end collisions and crushing under tires, road mortality can be predicted from the study of Mendelsohn et al. (2009) as a basis, although it would be helpful to have the availability of more studies like that of Mendelsohn et al. (2009) at additional locations. My analysis of the Mendelsohn et al. (2009) data resulted in an estimated 3,900 animals killed per mile along a county road in Contra Costa County. Two percent of the estimated number of fatalities were birds, and the balance was composed of 34% mammals (many mice and pocket mice, but also ground squirrels, desert cottontails, striped skunks, American badgers, raccoons, and others), 52.3% amphibians (large numbers of California tiger salamanders and California redlegged frogs, but also Sierran treefrogs, western toads, arboreal salamanders, slender salamanders and others), and 11.7% reptiles (many western fence lizards, but also skinks, alligator lizards, and snakes of various species). VMT is useful for predicting wildlife mortality because I was able to quantify miles traveled along the studied reach of Vasco Road during the time period of the Mendelsohn et al. (2009), hence enabling a rate of fatalities per VMT that can be projected to other sites, assuming similar collision fatality rates.

Predicting project-generated traffic impacts to wildlife

The IS/MND does not report a predicted annual VMT. Fortunately, I have maintained a data base of VMT and floorspace of proposed warehouses in California. It is unclear whether the project would include the same type of traffic as typical of the warehouse projects that contributed to my data base, but the type of traffic is likely near enough in volume and trip lengths for the purpose of demonstrating how traffic-generated impacts to wildlife can be analyzed. Among 26 warehouse projects, mean annual VMT/square foot pf floor space was 20.57. Applying this mean to the square footage of the project would predict 1,670,490 annual VMT.

2b.17

During the Mendelsohn et al. (2009) study, 19,500 cars traveled Vasco Road daily, so the vehicle miles that contributed to my estimate of non-volant fatalities was 19,500 cars and trucks × 2.5 miles × 365 days/year × 1.25 years = 22,242,187.5 vehicle miles per 12,187 wildlife fatalities, or 1,825 vehicle miles per fatality. This rate divided into the predicted annual VMT, above, would predict 915 vertebrate wildlife fatalities per year.

Based on my analysis, the project-generated traffic would cause substantial, significant impacts to wildlife. The IS/MND does not address this potential impact, let alone propose to mitigate it. Mitigation measures to improve wildlife safety along roads are available and are feasible, and they need exploration for their suitability with the proposed project. Given the predicted level of project-generated, traffic-caused mortality, and the lack of any proposed mitigation, it is my opinion that the proposed project would result in potentially significant adverse biological impacts. A fair argument can be made for the need to prepare an EIR to appropriately analyze the potential impacts of project-generated automobile traffic on wildlife.

CUMULATIVE IMPACTS

The IS/MND presents a flawed analysis of cumulative impacts, including to biological resources. The IS/MND asserts that "... potential Project-related impacts are either less than significant or would be less than significant with mitigation incorporated." And, "Given that the potential Project-related impacts would be mitigated to a less than significant level, implementation of the proposed Project would not result in impacts that are cumulatively considerable when evaluated with the impacts of other current projects, or the effects of probable future projects." The IS/MND contrives the false standard that a given project impact is cumulatively considerable only when it has not been fully mitigated at the project level. The IS/MND implies that cumulative impacts are really residual impacts left over by inadequate mitigation of project impacts. This notion of residual impacts being the source of cumulative impacts is inconsistent with CEQA's definition of cumulative effects. Individually mitigated projects do not negate the significance of cumulative impacts. If they did, then CEQA would not require a cumulative effects analysis. To summarize, the IS/MND presents no cumulative effects analysis as defined in two ways by CEQA.

Table 3 includes an example of how a cumulative analysis can begin. Table 3 includes a recently proposed project in City of San Bernardino – the Amazing 34 project, which I predicted would result in 500 wildlife-vehicle collision fatalities annually. Several other currently proposed similar projects are listed, as well. The City's web site includes 28 industrial/commercial projects in the planning phase, all of which should contribute to an expanded version of Table 3. But even considering only the four projects in Table 3, 15,519 annual wildlife fatalities are predictable based on the volumes of traffic that would be generated by these projects. This is an example of cumulative impacts to wildlife that has not been addressed in the IS/MND.

2-57

2b.17 Cont. **Table 3.** Project attributes of some of the projects recently built or under consideration in the City of San Bernardino, and which contribute to cumulative impacts to wildlife. Entries in red font are Annual VMT I predicted based in my data base of annual VMT predictions as a function of square-footage of floor space of 26 other industrial buildings that I reviewed.

Project	Acres	Square feet	Annual VMT	Annual wildlife fatalities
Amazing 34	3.84	77,562	913,213	500
Truck Terminal Facility	4.02	89,475	1,840,501	1,008
The Landing	53	1,153,644	23,730,457	13,003
Industrial Warehouse	4.02	89,457	1,840,130	1,008
Total	64.83	14,101,138	28,324,301	15,519

2b.18 Cont.

2b.19

At least a fair argument can be made for the need to prepare a new EIR to appropriately analyze potential project contributions to cumulative impacts to wildlife in the City. To do this, ongoing development in the City needs to be examined for its contributions to habitat fragmentation and how this fragmentation is affecting wildlife movement in the region. It also needs to examine City-wide annual VMT and to what degree this VMT is contributing to wildlife-vehicle collision mortality.

MITIGATION

Mitigation Measure BIO-1: Nesting Bird Survey.

Whereas I concur that preconstruction, take-avoidance surveys should be completed, in my experience, the majority of bird nests would not be found by biologists assigned to the survey. For instance, I surveyed for grassland nesters, including as part of an intensive survey effort that I performed from March through mid-August 2023 on another Central Valley site. I surveyed the site 30 times. I found that the nests of grassland birds are the most difficult to locate. Cavity nesters can more effectively defend their nests against predators, whereas ground nesters, which include bird species that occur at the project site, are highly adept at concealing their nests both physically and behaviorally. Based on my experience, it is highly likely that preconstruction survey would fail to find any of the nests of ground-nesting birds that truly occur on the project site. The IS/MND's implication that preconstruction survey would reduce potential impacts to nesting birds to less-than-significant is unsubstantiated by evidence in the IS/MND. It would help to cite examples of the success of this measure applied elsewhere.

Mitigation Measure BIO-2: Nesting Bird Buffer. If nesting birds are encountered, a qualified biologist must establish an avoidance buffer zone around the nest (buffer zones vary according to species involved and shall be determined by the qualified biologist). No activities that would adversely affect the nest shall occur within the buffer zone until the qualified biologist has determined the nest is no longer active and the young are no longer dependent on the nest.

City of San Bernardino Final MND February 2024 This mitigation language allows a single individual to make a subjective decision, outside the public's view, to determine the buffer area for any given species. This measure lacks objective criteria, and is unenforceable.

RECOMMENDED MEASURES

Road Mortality: Compensatory mitigation is needed for the increased wildlife mortality that would be caused by bird-window collisions and the project-generated road traffic in the region. I suggest that this mitigation can be directed toward funding research to identify fatality patterns and effective impact reduction measures such as reduced speed limits and wildlife under-crossings or overcrossings of particularly dangerous road segments. Compensatory mitigation can also be provided in the form of donations to wildlife rehabilitation facilities (see below).

Fund Wildlife Rehabilitation Facilities: Compensatory mitigation ought also to include funding contributions to wildlife rehabilitation facilities to cover the costs of injured animals that will be delivered to these facilities for care. Many animals would likely be injured by collisions with automobiles traveling to and from the project's buildings.

Landscaping: If the project goes forward, California native plant landscaping (i.e., chaparral, grassland, and locally appropriate scrub plants) should be considered to be used as opposed to landscaping with lawn and exotic shrubs. Native plants offer more structure, cover, food resources, and nesting substrate for wildlife than landscaping with lawn. Native plant landscaping has been shown to increase the abundance of arthropods which act as importance sources of food for wildlife and are crucial for pollination and plant reproduction (Narango et al. 2017, Adams et al. 2020, Smallwood and Wood 2022.). Further, many endangered and threated insects require native host plants for reproduction and migration, e.g., monarch butterfly. Around the world, landscaping with native plants over exotic plants increases the abundance and diversity of birds, and is particularly valuable to native birds (Lerman and Warren 2011, Burghardt et al. 2008, Berthon et al. 2021, Smallwood and Wood 2022). Landscaping with native plants is a way to maintain or to bring back some of the natural habitat and lessen the footprint of urbanization by acting as interconnected patches of habitat for wildlife (Goddard et al. 2009, Tallamy 2020). Lastly, not only does native plant landscaping benefit wildlife, it requires less water and maintenance than traditional landscaping with lawn and hedges.

Thank you for your consideration,

Show Sullived

Shawn Smallwood, Ph.D.

2b.19 Cont.

LITERATURE CITED

- Adams, B. J., E. Li, C. A. Bahlai, E. K. Meineke, T. P. McGlynn, and B. V. Brown. 2020. Local and landscape-scale variables shape insect diversity in an urban biodiversity hot spot. Ecological Applications 30(4):e02089. 10.1002/eap.2089
- Berthon, K., F. Thomas, and S. Bekessy. 2021. The role of 'nativenes' in urban greening to support animal biodiversity. Landscape and Urban Planning 205:103959. <u>https://doi.org/10.1016/j.landurbplan.2020.103959</u>
- Bishop, C. A. and J. M. Brogan. 2013. Estimates of Avian Mortality Attributed to Vehicle Collisions in Canada. Avian Conservation and Ecology 8:2. <u>http://dx.doi.org/10.5751/ACE-00604-080202</u>.
- Burghardt, K. T., D. W. Tallamy, and W. G. Shriver. 2008. Impact of native plants on bird and butterfly biodiversity in suburban landscapes. Conservation Biology 23:219-224.
- CDFW (California Department of Fish and Wildlife). 2018. Protocols for surveying and evaluating impacts to special status native plant populations and sensitive natural communities. <u>https://nrm.dfg.ca.go</u>
- Forman, T. T., D. Sperling, J. A. Bisonette, A. P. Clevenger, C. D. Cutshall, V. H. Dale, L. Fahrig, R. France, C. R. Goldman, K. Heanue, J. A. Jones, F. J. Swanson, T. Turrentine, and T. C. Winter. 2003. Road Ecology. Island Press, Covello, California.
- Goddard, M. A., A. J. Dougill, and T. G. Benton. 2009. Scaling up from gardens: biodiversity conservation in urban environments. Trends in Ecology and Evolution 25:90-98. doi:10.1016/j.tree.2009.07.016
- Hernandez Environmental Services. 2023. General Biological Assessment for Assessor's Parcel Numbers 0281-301-17, 20, 21, 0281-311-06, 07, 08, 11, 12, 18, and 19, City of San Bernardino, San Bernardino County, California. Prepared for EPD Solutions, Lake Elsinore, California.
- Lerman, S. B. and P. S. Warren. 2011. The conservation value of residential yards: linking birds and people. Ecological Applications 21:1327-1339.
- Loss, S. R., T. Will, and P. P. Marra. 2014. Estimation of bird-vehicle collision mortality on U.S. roads. Journal of Wildlife Management 78:763-771.
- Mendelsohn, M., W. Dexter, E. Olson, and S. Weber. 2009. Vasco Road wildlife movement study report. Report to Contra Costa County Public Works Department, Martinez, California.

- Narango, D. L., D. W. Tallamy, and P. P. Marra. 2017. Native plants improve breeding and foraging habitat for an insectivorous bird. Biological Conservation 213:42-50.
- Runge, C. A., T. G. Martin, H. P. Possingham, S. G. Willis, and R. A. Fuller. 2014. Conserving mobile species. Frontiers in Ecology and Environment 12(7): 395–402, doi:10.1890/130237.
- Santos, S. M., F. Carvalho, and A. Mira. 2011. How long do the dead survive on the road? Carcass persistence probability and implications for road-kill monitoring surveys. PLoS ONE 6(9): e25383. doi:10.1371/journal.pone.0025383
- Shuford, W. D., and T. Gardali, [eds.]. 2008. California bird species of special concern: a ranked assessment of species, subspecies, and distinct populations of birds of immediate conservation concern in California. Studies of Western Birds 1. Western Field Ornithologists, Camarillo, California.
- Smallwood, K. S. 2015. Habitat fragmentation and corridors. Pages 84-101 in M. L. Morrison and H. A. Mathewson, Eds., Wildlife habitat conservation: concepts, challenges, and solutions. John Hopkins University Press, Baltimore, Maryland, USA.
- Smallwood, K. S. 2022. Utility-scale solar impacts to volant wildlife. Journal of Wildlife Management: e22216. <u>https://doi.org/10.1002/jwmg.22216</u>
- Smallwood, N. L., and E. M. Wood. 2022. The ecological role of native-plant landscaping in residential yards to birds during the nonbreeding period. Ecosphere 2022;e4360.
- Tallamy, D.W. 2020. Nature's Best Hope: A New Approach to Conservation that Starts in Your Yard. Timber Press.
- Taylor, P. D., S. A. Mackenzie, B. G. Thurber, A. M. Calvert, A. M. Mills, L. P. McGuire, and C. G. Guglielmo. 2011. Landscape movements of migratory birds and bats reveal an expanded scale of stopover. PlosOne 6(11): e27054. doi:10.1371/journal.pone.0027054.
- Warnock, N. 2010. Stopping vs. staging: the difference between a hop and a jump. Journal of Avian Biology 41:621-626.
- Yahner, R. H. 1982. Avian nest densities and nest-site selection in farmstead shelterbelts. The Wilson Bulletin 94:156-175.
- Young, H. 1948. A comparative study of nesting birds in a five-acre park. The Wilson Bulletin 61:36-47.

Kenneth Shawn Smallwood Curriculum Vitae

3108 Finch Street Davis, CA 95616 Phone (530) 756-4598 Cell (530) 601-6857 puma@dcn.org Born May 3, 1963 in Sacramento, California. Married, father of two.

Ecologist

Expertise

- Finding solutions to controversial problems related to wildlife interactions with human industry, infrastructure, and activities;
- Wildlife monitoring and field study using GPS, thermal imaging, behavior surveys;
- Using systems analysis and experimental design principles to identify meaningful ecological patterns that inform management decisions.

Education

Ph.D. Ecology, University of California, Davis. September 1990.
M.S. Ecology, University of California, Davis. June 1987.
B.S. Anthropology, University of California, Davis. June 1985.
Corcoran High School, Corcoran, California. June 1981.

Experience

- 762 professional reports, including:
- 90 peer reviewed publications
- 24 in non-reviewed proceedings
- 646 reports, declarations, posters and book reviews
- 8 in mass media outlets
- 92 public presentations of research results

Editing for scientific journals: Guest Editor, Wildlife Society Bulletin, 2012-2013, of invited papers representing international views on the impacts of wind energy on wildlife and how to mitigate the impacts. Associate Editor, Journal of Wildlife Management, March 2004 to 30 June 2007. Editorial Board Member, Environmental Management, 10/1999 to 8/2004. Associate Editor, Biological Conservation, 9/1994 to 9/1995.

Member, Alameda County Scientific Review Committee (SRC), August 2006 to April 2011. The five-member committee investigated causes of bird and bat collisions in the Altamont Pass Wind Resource Area, and recommended mitigation and monitoring measures. The SRC reviewed the science underlying the Alameda County Avian Protection Program, and advised

the County on how to reduce wildlife fatalities.

- Consulting Ecologist, 2004-2007, California Energy Commission (CEC). Provided consulting services as needed to the CEC on renewable energy impacts, monitoring and research, and produced several reports. Also collaborated with Lawrence-Livermore National Lab on research to understand and reduce wind turbine impacts on wildlife.
- Consulting Ecologist, 1999-2013, U.S. Navy. Performed endangered species surveys, hazardous waste site monitoring, and habitat restoration for the endangered San Joaquin kangaroo rat, California tiger salamander, California red-legged frog, California clapper rail, western burrowing owl, salt marsh harvest mouse, and other species at Naval Air Station Lemoore; Naval Weapons Station, Seal Beach, Detachment Concord; Naval Security Group Activity, Skaggs Island; National Radio Transmitter Facility, Dixon; and, Naval Outlying Landing Field Imperial Beach.
- Part-time Lecturer, 1998-2005, California State University, Sacramento. Instructed Mammalogy, Behavioral Ecology, and Ornithology Lab, Contemporary Environmental Issues, Natural Resources Conservation.
- Senior Ecologist, 1999-2005, BioResource Consultants. Designed and implemented research and monitoring studies related to avian fatalities at wind turbines, avian electrocutions on electric distribution poles across California, and avian fatalities at transmission lines.
- Chairman, Conservation Affairs Committee, The Wildlife Society--Western Section, 1999-2001. Prepared position statements and led efforts directed toward conservation issues, including travel to Washington, D.C. to lobby Congress for more wildlife conservation funding.
- Systems Ecologist, 1995-2000, Institute for Sustainable Development. Headed ISD's program on integrated resources management. Developed indicators of ecological integrity for large areas, using remotely sensed data, local community involvement and GIS.
- Associate, 1997-1998, Department of Agronomy and Range Science, University of California, Davis. Worked with Shu Geng and Mingua Zhang on several studies related to wildlife interactions with agriculture and patterns of fertilizer and pesticide residues in groundwater across a large landscape.
- Lead Scientist, 1996-1999, National Endangered Species Network. Informed academic scientists and environmental activists about emerging issues regarding the Endangered Species Act and other environmental laws. Testified at public hearings on endangered species issues.
- Ecologist, 1997-1998, Western Foundation of Vertebrate Zoology. Conducted field research to determine the impact of past mercury mining on the status of California red-legged frogs in Santa Clara County, California.
- Senior Systems Ecologist, 1994-1995, EIP Associates, Sacramento, California. Provided consulting services in environmental planning, and quantitative assessment of land units for their conservation and restoration opportunities basedon ecological resource requirements of 29 special-status species. Developed ecological indicators for prioritizing areas within Yolo County

to receive mitigation funds for habitat easements and restoration.

Post-Graduate Researcher, 1990-1994, Department of Agronomy and Range Science, U.C. Davis. Under Dr. Shu Geng's mentorship, studied landscape and management effects on temporal and spatial patterns of abundance among pocket gophers and species of Falconiformes and Carnivora in the Sacramento Valley. Managed and analyzed a data base of energy use in California agriculture. Assisted with landscape (GIS) study of groundwater contamination across Tulare County, California.

- Work experience in graduate school: Co-taught Conservation Biology with Dr. Christine Schonewald, 1991 & 1993, UC Davis Graduate Group in Ecology; Reader for Dr. Richard Coss's course on Psychobiology in 1990, UC Davis Department of Psychology; Research Assistant to Dr. Walter E. Howard, 1988-1990, UC Davis Department of Wildlife and Fisheries Biology, testing durable baits for pocket gopher management in forest clearcuts; Research Assistant to Dr. Terrell P. Salmon, 1987-1988, UC Wildlife Extension, Department of Wildlife and Fisheries Biology, developing empirical models of mammal and bird invasions in North America, and a rating system for priority research and control of exotic species based on economic, environmental and human health hazards in California. Student Assistant to Dr. E. Lee Fitzhugh, 1985-1987, UC Cooperative Extension, Department of Wildlife and Fisheries Biology, developing and implementing statewide mountain lion track count for long-term monitoring.
- Fulbright Research Fellow, Indonesia, 1988. Tested use of new sampling methods for numerical monitoring of Sumatran tiger and six other species of endemic felids, and evaluated methods used by other researchers.

Projects

<u>Repowering wind energy projects</u> through careful siting of new wind turbines using map-based collision hazard models to minimize impacts to volant wildlife. Funded by wind companies (principally NextEra Renewable Energy, Inc.), California Energy Commission and East Bay Regional Park District, I have collaborated with a GIS analyst and managed a crew of five field biologists performing golden eagle behavior surveys and nocturnal surveys on bats and owls. The goal is to quantify flight patterns for development of predictive models to more carefully site new wind turbines in repowering projects. Focused behavior surveys began May 2012 and continue. Collision hazard models have been prepared for seven wind projects, three of which were built. Planning for additional repowering projects is underway.

<u>Test avian safety of new mixer-ejector wind turbine (MEWT)</u>. Designed and implemented a beforeafter, control-impact experimental design to test the avian safety of a new, shrouded wind turbine developed by Ogin Inc. (formerly known as FloDesign Wind Turbine Corporation). Supported by a \$718,000 grant from the California Energy Commission's Public Interest Energy Research program and a 20% match share contribution from Ogin, I managed a crew of seven field biologists who performed periodic fatality searches and behavior surveys, carcass detection trials, nocturnal behavior surveys using a thermal camera, and spatial analyses with the collaboration of a GIS analyst. Field work began 1 April 2012 and ended 30 March 2015 without Ogin installing its MEWTs, but we still achieved multiple important scientific advances.

<u>Reduce avian mortality due to wind turbines at Altamont Pass</u>. Studied wildlife impacts caused by 5,400 wind turbines at the world's most notorious wind resource area. Studied how impacts are perceived by monitoring and how they are affected by terrain, wind patterns, food resources, range management practices, wind turbine operations, seasonal patterns, population cycles, infrastructure management such as electric distribution, animal behavior and social interactions.

<u>Reduce avian mortality on electric distribution poles</u>. Directed research toward reducing bird electrocutions on electric distribution poles, 2000-2007. Oversaw 5 founds of fatality searches at 10,000 poles from Orange County to Glenn County, California, and produced two large reports.

<u>Cook et al. v. Rockwell International et al., No. 90-K-181 (D. Colorado)</u>. Provided expert testimony on the role of burrowing animals in affecting the fate of buried and surface-deposited radioactive and hazardous chemical wastes at the Rocky Flats Plant, Colorado. Provided expert reports based on four site visits and an extensive document review of burrowing animals. Conducted transect surveys for evidence of burrowing animals and other wildlife on and around waste facilities. Discovered substantial intrusion of waste structures by burrowing animals. I testified in federal court in November 2005, and my clients were subsequently awarded a \$553,000,000 judgment by a jury. After appeals the award was increased to two billion dollars.

<u>Hanford Nuclear Reservation Litigation</u>. Provided expert testimony on the role of burrowing animals in affecting the fate of buried radioactive wastes at the Hanford Nuclear Reservation, Washington. Provided three expert reports based on three site visits and extensive document review. Predicted and verified a certain population density of pocket gophers on buried waste structures, as well as incidence of radionuclide contamination in body tissue. Conducted transect surveys for evidence of burrowing animals and other wildlife on and around waste facilities. Discovered substantial intrusion of waste structures by burrowing animals.

<u>Expert testimony and declarations</u> on proposed residential and commercial developments, gas-fired power plants, wind, solar and geothermal projects, water transfers and water transfer delivery systems, endangered species recovery plans, Habitat Conservation Plans and Natural Communities Conservation Programs. Testified before multiple government agencies, Tribunals, Boards of Supervisors and City Councils, and participated with press conferences and depositions. Prepared expert witness reports and court declarations, which are summarized under Reports (below).

<u>Protocol-level surveys for special-status species</u>. Used California Department of Fish and Wildlife and US Fish and Wildlife Service protocols to search for California red-legged frog, California tiger salamander, arroyo southwestern toad, blunt-nosed leopard lizard, western pond turtle, giant kangaroo rat, San Joaquin kangaroo rat, San Joaquin kit fox, western burrowing owl, Swainson's hawk, Valley elderberry longhorn beetle and other special-status species.

<u>Conservation of San Joaquin kangaroo rat.</u> Performed research to identify factors responsible for the decline of this endangered species at Lemoore Naval Air Station, 2000-2013, and implemented habitat enhancements designed to reverse the trend and expand the population.

<u>Impact of West Nile Virus on yellow-billed magpies</u>. Funded by Sacramento-Yolo Mosquito and Vector Control District, 2005-2008, compared survey results pre- and post-West Nile Virus epidemic for multiple bird species in the Sacramento Valley, particularly on yellow-billed magpie and American crow due to susceptibility to WNV.

<u>Workshops on HCPs</u>. Assisted Dr. Michael Morrison with organizing and conducting a 2-day workshop on Habitat Conservation Plans, sponsored by Southern California Edison, and another 1-day workshop sponsored by PG&E. These Workshops were attended by academics, attorneys, and consultants with HCP experience. We guest-edited a Proceedings published in Environmental Management.

<u>Mapping of biological resources along Highways 101, 46 and 41</u>. Used GPS and GIS to delineate vegetation complexes and locations of special-status species along 26 miles of highway in San Luis Obispo County, 14 miles of highway and roadway in Monterey County, and in a large area north of Fresno, including within reclaimed gravel mining pits.

<u>GPS mapping and monitoring at restoration sites and at Caltrans mitigation sites</u>. Monitored the success of elderberry shrubs at one location, the success of willows at another location, and the response of wildlife to the succession of vegetation at both sites. Also used GPS to monitor the response of fossorial animals to yellow star-thistle eradication and natural grassland restoration efforts at Bear Valley in Colusa County and at the decommissioned Mather Air Force Base in Sacramento County.

<u>Mercury effects on Red-legged Frog</u>. Assisted Dr. Michael Morrison and US Fish and Wildlife Service in assessing the possible impacts of historical mercury mining on the federally listed California red-legged frog in Santa Clara County. Also measured habitat variables in streams.

<u>Opposition to proposed No Surprises rule</u>. Wrote a white paper and summary letter explaining scientific grounds for opposing the incidental take permit (ITP) rules providing ITP applicants and holders with general assurances they will be free of compliance with the Endangered Species Act once they adhere to the terms of a "properly functioning HCP." Submitted 188 signatures of scientists and environmental professionals concerned about No Surprises rule US Fish and Wildlife Service, National Marine Fisheries Service, all US Senators.

<u>Natomas Basin Habitat Conservation Plan alternative</u>. Designed narrow channel marsh to increase the likelihood of survival and recovery in the wild of giant garter snake, Swainson's hawk and Valley Elderberry Longhorn Beetle. The design included replication and interspersion of treatments for experimental testing of critical habitat elements. I provided a report to Northern Territories, Inc.

Assessments of agricultural production system and environmental technology transfer to China. Twice visited China and interviewed scientists, industrialists, agriculturalists, and the Directors of the Chinese Environmental Protection Agency and the Department of Agriculture to assess the need and possible pathways for environmental clean-up technologies and trade opportunities between the US and China.

<u>Yolo County Habitat Conservation Plan</u>. Conducted landscape ecology study of Yolo County to spatially prioritize allocation of mitigation efforts to improve ecosystem functionality within the County from the perspective of 29 special-status species of wildlife and plants. Used a hierarchically structured indicators approach to apply principles of landscape and ecosystem ecology, conservation biology, and local values in rating land units. Derived GIS maps to help guide the conservation area design, and then developed implementation strategies.

<u>Mountain lion track count</u>. Developed and conducted a carnivore monitoring program throughout California since 1985. Species counted include mountain lion, bobcat, black bear, coyote, red and gray fox, raccoon, striped skunk, badger, and black-tailed deer. Vegetation and land use are also monitored. Track survey transect was established on dusty, dirt roads within randomly selected quadrats.

<u>Sumatran tiger and other felids</u>. Upon award of Fulbright Research Fellowship, I designed and initiated track counts for seven species of wild cats in Sumatra, including Sumatran tiger, fishing cat, and golden cat. Spent four months on Sumatra and Java in 1988, and learned Bahasa Indonesia, the official Indonesian language.

<u>Wildlife in agriculture</u>. Beginning as post-graduate research, I studied pocket gophers and other wildlife in 40 alfalfa fields throughout the Sacramento Valley, and I surveyed for wildlife along a 200 mile road transect since 1989 with a hiatus of 1996-2004. The data are analyzed using GIS and methods from landscape ecology, and the results published and presented orally to farming groups in California and elsewhere. I also conducted the first study of wildlife in cover crops used on vineyards and orchards.

<u>Agricultural energy use and Tulare County groundwater study</u>. Developed and analyzed a data base of energy use in California agriculture, and collaborated on a landscape (GIS) study of groundwater contamination across Tulare County, California.

<u>Pocket gopher damage in forest clear-cuts</u>. Developed gopher sampling methods and tested various poison baits and baiting regimes in the largest-ever field study of pocket gopher management in forest plantations, involving 68 research plots in 55 clear-cuts among 6 National Forests in northern California.

<u>Risk assessment of exotic species in North America</u>. Developed empirical models of mammal and bird species invasions in North America, as well as a rating system for assigning priority research and control to exotic species in California, based on economic, environmental, and human health hazards.

Peer Reviewed Publications

- Smallwood, K. S. 2022. Utility-scale solar impacts to volant wildlife. Journal of Wildlife Management: e22216. <u>https://doi.org/10.1002/jwmg.22216</u>
- Smallwood, K. S., and N. L. Smallwood. 2021. Breeding Density and Collision Mortality of Loggerhead Shrike (*Lanius ludovicianus*) in the Altamont Pass Wind Resource Area. Diversity 13, 540. <u>https://doi.org/10.3390/d13110540</u>.
- Smallwood, K. S. 2020. USA wind energy-caused bat fatalities increase with shorter fatality search intervals. Diversity 12(98); <u>https://doi.org/10.3390/d12030098</u>
- Smallwood, K. S., D. A. Bell, and S. Standish. 2020. Dogs detect larger wind energy impacts on bats and birds. Journal of Wildlife Management 84:852-864. DOI: 10.1002/jwmg.21863.

Smallwood, K. S., and D. A. Bell. 2020. Relating bat passage rates to wind turbine fatalities.

Diversity 12(84); doi:10.3390/d12020084.

- Smallwood, K. S., and D. A. Bell. 2020. Effects of wind turbine curtailment on bird and bat fatalities. Journal of Wildlife Management 84:684-696. DOI: 10.1002/jwmg.21844
- Kitano, M., M. Ino, K. S. Smallwood, and S. Shiraki. 2020. Seasonal difference in carcass persistence rates at wind farms with snow, Hokkaido, Japan. Ornithological Science 19: 63 – 71.
- Smallwood, K. S. and M. L. Morrison. 2018. Nest-site selection in a high-density colony of burrowing owls. Journal of Raptor Research 52:454-470.
- Smallwood, K. S., D. A. Bell, E. L. Walther, E. Leyvas, S. Standish, J. Mount, B. Karas. 2018. Estimating wind turbine fatalities using integrated detection trials. Journal of Wildlife Management 82:1169-1184.
- Smallwood, K. S. 2017. Long search intervals under-estimate bird and bat fatalities caused by wind turbines. Wildlife Society Bulletin 41:224-230.
- Smallwood, K. S. 2017. The challenges of addressing wildlife impacts when repowering wind energy projects. Pages 175-187 in Köppel, J., Editor, Wind Energy and Wildlife Impacts: Proceedings from the CWW2015 Conference. Springer. Cham, Switzerland.
- May, R., Gill, A. B., Köppel, J. Langston, R. H.W., Reichenbach, M., Scheidat, M., Smallwood, S., Voigt, C. C., Hüppop, O., and Portman, M. 2017. Future research directions to reconcile wind turbine-wildlife interactions. Pages 255-276 in Köppel, J., Editor, Wind Energy and Wildlife Impacts: Proceedings from the CWW2015 Conference. Springer. Cham, Switzerland.
- Smallwood, K. S. 2017. Monitoring birds. M. Perrow, Ed., Wildlife and Wind Farms Conflicts and Solutions, Volume 2. Pelagic Publishing, Exeter, United Kingdom. <u>www.bit.ly/2v3cR9Q</u>
- Smallwood, K. S., L. Neher, and D. A. Bell. 2017. Turbine siting for raptors: an example from Repowering of the Altamont Pass Wind Resource Area. M. Perrow, Ed., Wildlife and Wind Farms - Conflicts and Solutions, Volume 2. Pelagic Publishing, Exeter, United Kingdom. www.bit.ly/2v3cR9Q
- Johnson, D. H., S. R. Loss, K. S. Smallwood, W. P. Erickson. 2016. Avian fatalities at wind energy facilities in North America: A comparison of recent approaches. Human–Wildlife Interactions 10(1):7-18.
- Sadar, M. J., D. S.-M. Guzman, A. Mete, J. Foley, N. Stephenson, K. H. Rogers, C. Grosset, K. S. Smallwood, J. Shipman, A. Wells, S. D. White, D. A. Bell, and M. G. Hawkins. 2015. Mange Caused by a novel Micnemidocoptes mite in a Golden Eagle (*Aquila chrysaetos*). Journal of Avian Medicine and Surgery 29(3):231-237.
- Smallwood, K. S. 2015. Habitat fragmentation and corridors. Pages 84-101 in M. L. Morrison and H. A. Mathewson, Eds., Wildlife habitat conservation: concepts, challenges, and solutions. John Hopkins University Press, Baltimore, Maryland, USA.

Response to Comment Letter 2b: Shawn Smallwood dated December 13, 2023.

Comment Letter 2b: Shawn Smallwood dated December 13, 2023.

Response to comment 2b.1: This comment introduces Dr. Smallwood and states that he is writing to comment on the analysis of environmental resources in the IS/MND. The comment summarized Dr. Smallwood's qualifications and experience as an expert in this field. Dr. Smallwood's CV was attached to the comment letter. This comment is introductory in nature and does not raise a specific issue with the adequacy of the IS/MND or raise any other CEQA issue. Therefore, no further response is required or provided.

Response to comment 2b.2: This comment describes the survey methodologies used by Noriko Smallwood during their visit to the Project site, the existing environmental setting at the time of the survey, and lists the species observed during the survey. The comment states that the site consisted predominantly of disturbed, annual grass and scattered shrubs and that 27 species of vertebrate wildlife at or adjacent to the project site, including 5 species with special status were identified.

As stated in Response to Comment 2.4 and as shown on Table 1 of the comment letter, several of the bird species referenced by Dr. Smallwood were documented offsite or flying over the site and were not seen utilizing the site. 10 of these species were observed offsite and 4 did not contain information as to whether they were observed. Additionally, Smallwood's study does not include information regarding the specific location of where each species was observed offsite in relation to the Project site. The information provided doesn't pertain to the specific conditions of the Project site or qualify as reliable evidence regarding the habitat of the Project site, therefore these 14 species are not considered as having the potential for presence on the Project site. As explained in Response to Comment 2.4, three of the avian species identified on the Project site have statuses indicated as (BCC, TTW, or BOP) and do not qualify as an official state or federally listed species (candidate, threatened, or endangered). The 10 remaining avian species observed on the Project site by the commenter do not have any special status and are not protected.

It should be noted that while curriculum vitae (cv) is provided for Dr. Kenneth Smallwood, no cv is provided for Noriko Smallwood; therefore, any conclusions made based on her observations do not rise to the level of expert opinion based on the information provided. This comment is informational and does not raise any specific CEQA issues or warrant any revisions to the IS/MND. No further response is warranted.

Response to comment 2b.3: This comment projects the number of wildlife species that would potentially be detectable to the Project site during the time of Dr. Smallwood's survey.

The modeling presented by Dr. Smallwood infers the total number of species that may have been detected with a longer survey or with additional biologists. The model predicts 40 species of wildlife were available to be detected on the morning that the comment letters site survey was conducted which left 13 species undetected during the site survey conducted by Hernanadez Environmental Services. However, the 13 species inferred to be undetected on the site were not identified through the model provided by the commentor. Thus, the species status cannot be inferred either. Additionally, as described in Response to Comment 2.4, the 27 species identified by Dr. Smallwood in Table 1 are not considered as having the potential for presence on the Project site or do not qualify as an official state or federally listed species (candidate, threatened, or endangered). Thus, the model is based on irrelevant data and does not provide facts or expert opinion supported by facts for assessing the presence or absence of sensitive habitats or listed species as it provides a speculative inference and prediction of the number of wildlife species that could have been identified during the field survey. Therefore, no determinations can be concluded from the inference of wildlife species using this model as it is mere speculation.

This comment is informational and does not raise any specific CEQA issues or warrant any revisions to the IS/MND. No further response is warranted.

Response to comment 2b.4: This comment asserts that a larger survey effort would be needed to assess wildlife species richness at the site. The comment states that based on a data acquired from a previous survey effort conducted by Dr. Smallwood across the Altamount Pass Wind Resource Area, with many more repeat surveys through the year, Noriko would likely detect 117 species wildlife at the site. The comment further states that assuming Noriko's ratio of special-status to non-special-status species was to hold through the detections of all 117 predicted species, then continued surveys would eventually detect 22 special-status species of wildlife on the Project site.

As described in Response to Comment 2.4 above, the species observed during the GBA field survey and during Dr. Smallwood's field surveys are not considered state or federal listed rare, threatened, or endangered species. Additionally, the field survey conducted by Dr. Smallwood included 14 species that were either identified offsite or did not provide the location of the occurrence. Therefore, the field survey referenced in determining the 117 species with the potential to be detected on the Project site doesn't pertain to the specific conditions of the Project site or qualify as reliable evidence. Further, referencing the larger survey effort across 167 km2 of annual grasslands of the Altamont Pass Wind Resource Area to infer species richness at the subject site is not appropriate and does not constitute fair argument. The referenced site contains open space and annual grassland that is undisturbed, whereas the proposed Project site contains disturbed, fragmented habitat surrounded by development. Thus, there is no nexus between the two sites and no determinations can be concluded from the inference of wildlife species richness using these survey efforts provided by Dr. Smallwood. Dr. Smallwood's assertion of species richness constitutes nothing more than speculation and unsubstantiated opinion.

This comment is informational and does not raise any specific CEQA issues or warrant any revisions to the IS/MND. No further response is warranted.

Response to comment 2b.5: This comment describes why a reasonably accurate characterization of an environmental setting is crucial in determining potential impacts of a project. Additionally, the comment describes the methods necessary to achieve an accurate characterization of the environmental setting for biological resources. This comment concludes by stating that the proposed Project did not follow these methods and is inadequate to accurately describe the setting.

Please refer to Response to Comment 2.6. This comment is introductory in nature and does not raise a specific issue with the adequacy of the IS/MND or raise any other CEQA issue. Therefore, no further response is required or provided.

Response to comment 2b.6: This comment states that the GBA did not accurately define the wildlife baseline, and the IS/MND therefore was inaccurate. The comment argues that the site survey did not explain the effort or methodology behind the site visit, and it is therefore difficult to assess the validity of the outcomes. The comment also states that the most effective methodology for habitat assessment is a survey of sufficient effort to determine whether each potentially occurring species truly occurs at the project site and that identifying the presence of a species confirms the existence of habitat of the species. The comment concludes that given this uncertainty associated with all the species that were not detected by Hernandez Environmental Services' reconnaissance survey, Hernandez Environmental Services' stated objective of determining presence/absence could not be achieved.

As described in Response to Comment 2.6, the field surveys conducted by Hernandez Environmental Services followed industry standard survey methods, which are at the discretion of the qualified biologist conducting the surveys, depending upon the conditions of the site being surveyed. The site was walked and surveyed

for 100 percent coverage. The site consists predominantly of disturbed, ruderal land with sparse non-native vegetation; therefore, no habitat constituent elements for sensitive species would have been required. Very few wildlife species (two bird species) were recorded on the site and documented within the GBA. As described in Response to Comment 2.8, the IS/MND never states that the field survey was used as the determination of special-status species absence. Rather, Hernandez Environmental Services conducted a literature review of the CNDDB and CNPS for special-status species with the potential to occur on or in the vicinity of the Project site, the results of which are shown in the IS/MND Table BIO-1, page 60. Based on the literature review, habitat requirements for special-status species, and the availability and quality of on-site habitats, it was determined that the Project site does not have the potential to support these species.

CDFW and USFWS are the state and federal agencies that administer survey protocols and requirements for various special status species. None of the species identified through literature review for the Project are subject to specific survey requirements per existing USFWS and CDFW guidance. Therefore, it is at the discretion of the qualified biologist to determine if focused surveys are required and the best practices for determining whether a species has the potential to occur within the biological study area.

Therefore, the IS/MND factually defines the wildlife baseline as described in the GBA prepared by Hernandez Environmental Services. This comment merely speculates that the environmental setting is inaccurate and does not contain any information, facts, or substantial evidence requiring changes to the IS/MND or preparation of a DEIR. No further response is warranted.

Response to comment 2b.7: This comment argues that the site survey did not explain the effort or methodology behind the site visit, and it is therefore difficult to assess the validity of the outcomes. This comment also asserts that the GBA did not accurately assess special-status species or conduct focused surveys.

As previously stated, the field surveys conducted by Hernandez Environmental Services followed industry standard survey methods, which are at the discretion of the qualified biologist conducting the surveys, depending upon the conditions of the site being surveyed. As described in Response to Comment 2.7, the environmental setting depicted in the site photos shown in Dr. Smallwood's report is consistent with that described in the GBA. As described in Response 2.4, only 10 of the species observed by the commenter were observed within the Project site. Further, none of the wildlife species identified by Dr. Smallwood are considered state or federal listed rare, threatened, or endangered species. Therefore, the general characterization of the Project site within the GBA is consistent with the findings provided by the commenter: the Project site is disturbed and supports avian species; no special status species were determined to be present within the Project site. The extent of Project surveys conducted and the subsequent findings of the GBA would not change with the inclusion of Dr. Smallwood's species list. Dr. Smallwood's observations of the Cooper's hawk offsite and the California horned lark on the site, although contrary to the GBA determinations, do not change the findings of the GBA. Neither of these species are listed species or species requiring focused or protocol surveys. CDFW and USFWS are the state and federal agencies that administer survey protocols and requirements for various special status species. None of the species identified through literature review for the Project are subject to specific survey requirements per existing USFWS and CDFW guidance. Therefore, it is at the discretion of the qualified biologist to determine if focused surveys are required and the best practices for determining whether a species has the potential to occur within the biological study area. Due to the absence of suitable habitat and the lack of recorded observations of such species during the GBA site visit, it was determined that no protocol-level species surveys were required.

Therefore, the IS/MND accurately analyzed impacts to special status species as described in the GBA from Hernandez Environmental Services. This comment merely speculates that focused surveys are required to determine species absence and does not contain any information, facts, or substantial evidence requiring changes to the IS/MND or preparation of a DEIR. No further response is warranted.

Response to comment 2b.8: This comment questions the validity of the database reviews utilized by the GBA.

As described in Response to Comment 2.5, the databases reviewed by Dr. Smallwood, included as Table 2 of the comment letter, utilized eBird and iNaturalist records. The records obtained from these two sources were used to determine species information for the Project area, including special-status species with potential to occur in the Project site vicinity. These databases do not provide substantial evidence to draw conclusions upon. The iNaturalist application includes an automated species identification tool and allows non-expert users to assist each other in identifying organisms from photographs. According to the iNaturalist website, it describes itself as "an online social network of people sharing biodiversity information to help each other learn about nature", with its primary goal being to connect people to nature. Observations of identified species on the iNaturalist application are classified as "Casual", "Needs ID" (needs identification), or "Research Grade" based on the quality of the data provided and the community identification process. As the records search for potentially occurring species in the comment letter does not specify which types of observations were used when determining species occurrence potential for the site, the findings are not predicated upon facts, or expert opinion supported by facts as required under CCR Title 14, Section 15384.

Similar to iNaturalist, eBird is an application that allows non-expert users to document bird sightings. The eBird website states that eBird "is for everyone interested in birds, regardless of location or previous experience." eBird relies on volunteer reviewers (expert and non-expert) to review records for accuracy. Further, the eBird website discloses that some records could be flagged for inaccuracy months or years after submittal. As such, eBird recorded species sightings are not factually reliable records for determining potentially occurring species for the Project area. The findings are not predicated upon facts, or expert opinion supported by facts as required under CCR Title 14, Section 15384, and the data used from the eBird application does not qualify as fair argument.

The CNDDB, which is brought into question by the commentor, is an inventory of the status and locations of rare plants and animals in California, and observations are field verified by scientists and experts. The CNDDB is utilized and relied upon by biologists and CDFW as an industry standard and is therefore supported by facts and expert opinion unlike the eBird and iNaturalist applications.

As described in Response to Comment 2.5, the data presented and used by Dr. Smallwood is inaccurate and the assertions made constitute nothing more than speculation and unsubstantiated opinion. This comment does not meet the minimum requirements under CEQA for substantial evidence, does not raise a fair argument, and only amounts to speculation. Therefore, preparation of an EIR is not required and no further response is warranted.

Response to comment 2b.9: This comment asserts that the GBA did not accurately assess the special-status bird species at or near the proposed Project site, and the IS/MND therefore was inaccurate. The comment states that based on Dr. Smallwood's database reviews and site visits, 134 special-status species of wildlife are known to occur near the site and that the IS/MND only analyzed 34 (32 percent) of those species for occurrence potential. The comment specifically refers to Dr. Smallwood's recording of the presence of Cooper's hawk adjacent to the site and California horned lark on the site.

As described in Response 2b.8 above, the list of species with occurrence potential presented in Table 2 of the comment letter are not predicated upon facts, or expert opinion supported by facts as required under CCR Title 14, Section 15384, and the data used from the eBird and iNaturalist applications do not qualify as fair argument. Additionally, as described in Response 2.4, only 10 of the species observed by the commenter were observed within the Project site. Further, none of the wildlife species identified by Dr. Smallwood are considered state or federal listed rare, threatened, or endangered species.

As described in Response to Comment 2.10, the GBA found that these species were absent from the site based upon the lack of suitable habitat. As previously stated, the site appeared to have recently been cleared of vegetation during the time of the GBA field survey. Additionally, The GBA found that the California horned lark was presumed absent from the Project site based upon the lack of suitable habitat (see Response to Comment 2.4). The California horned lark is not listed as an endangered, threatened, or rare species under CDFW or USFW. Rather, they are ranked as State Rank 4 (SR 4), or "Apparently Secure", which are species defined as being at a fairly low risk of extirpation in the state due to an extensive range and/or many populations or occurrences, but with possible cause for some concern as a result of local recent declines, threats, or other factors. Protections for these species are provided by the federal Migratory Bird Treaty Act and Sections 3503, 3503.5, and 3513 of the California Fish and Game Code which prohibit take of all birds and their active nests. The GBA includes discussions on the protection of migratory nesting birds and measures to avoid impacts to bird species that may be nesting on or adjacent to the site prior to the initiation of Project activities.

This comment merely speculates that the GBA inaccurately assessed special status bird species and does not meet the requirements under CEQA for substantial evidence described in Response to Comment 2.5, does not raise a fair argument and does not contain any facts requiring changes to the IS/MND and preparation of an EIR is not required.

Response to comment 2b.10: This comment asserts that the GBA did not accurately assess the special-status plant species at or near the proposed Project site, and the IS/MND therefore was inaccurate.

As described in Response to Comment 2.11, smooth tarplant, a CNPS 1B.1 species, was not observed during the GBA field visit. As noted by the comment letter, the survey was not conducted during the species blooming period. In addition, the site appeared to have been recently mowed prior to the GBA field visit. However, due to the CNDDB documentation of the species previously on the site, a focused survey for the species was conducted during May of 2023, which is the appropriate time of year to identify the species consistent with CDFW reconnaissance survey guidelines. Page 5 of the 2018 CDFW Protocols for Surveying and Evaluating Impacts to Special Status Native Plant Populations and Sensitive Natural Communities suggest multiple visits to the site could be needed to identify a particular plant species in diagnosable stages if warranted by the species list. The botanist conducting the survey determined that all species on site were identifiable under the site conditions and that a follow up survey later in the season would be necessary for additional identifications.

Therefore, the GBA and focused survey for smooth tarplant met the standards of the CDFW reconnaissance survey guidelines and the IS/MND accurately and fully analyzed the special-status plant species. The comment is speculative, does not raise a fair argument, and does not contain any information requiring changes to the IS/MND or necessitating preparation of a DEIR. No further response is warranted.

Response to comment 2b.11: This comment states that the IS/MND includes flawed analysis of special status species, as smooth tarplant is listed as a 1.B1 CNPS species. The comment states that the IS/MND erroneously claims that smooth tarplant is not state or federally listed as Threatened or Endangered, as CNDDB identifies plant species of 1.B1 rank as rare species, which is one of the three key terms in CEQA that qualifies a species as a special-status species. The comment claims that smooth tarplant is a species and that destroying 300 individuals of a rare plant species would easily qualify as a significant impact.

Smooth tarplant is not listed by CDFW or USFW as a candidate, endangered, or threatened species (listed species). However, Smooth tarplant is on the Watchlist and is considered rare according to the CNDDB ranking of 1.B.1. The IS/MND and GBA determined that the removal of smooth tarplant did not meet the standard of a potentially significant impact, as threshold a) for Biological Resources within Appendix G of

the CEQA guidelines assesses whether biological impacts would qualify as "a substantial adverse effect" to species habitat or populations identified as a candidate, sensitive, or special status species in local or regional plans, policies, or regulations, or by the CDFW or USFW. The GBA and IS/MND recognize Smooth tarplant as a special status species (p. As stated in the IS/MND on page 60, "there are no local or regional protections, policies, or removal requirements for this species. Since smooth tarplant is not listed or protected by a local, state, federal, or any outside agency, and no removal requirements currently exist, determination on the significance of the smooth tarplant individuals identified on the Project site is deferred to the certified biologist".

As described above in Response to Comment 2.6, the GBA determined that the Project site is disturbed, fragmented, and supports degraded habitat quality. Based on habitat requirements for specific specialstatus wildlife species and the availability and quality of habitats needed by each species, the Project site does not provide suitable habitat for any of the special-status wildlife species known to occur in the area. Although smooth tarplant is listed as a rare species under the CNDDB rank of 1.B1, the smooth tarplant population within the Project site is not located within important or significant habitat, thus it is not considered a substantial adverse effect to remove these individuals.

Therefore, the IS/MND and GBA by Hernandez Environmental Services provide a factual analysis of the smooth tarplant individuals and provided substantial evidence as to why removal of the rare species on site does not substantiate an adverse effect. The comment, however, is speculative, does not raise a fair argument, and does not contain any information requiring changes to the IS/MND or necessitating preparation of a DEIR. No further response is warranted.

Response to comment 2b.12: This comment states that the IS/MND incompletely and inaccurately characterized the environmental setting by stating that no special-status species were observed during the field investigation conducted by Hernandez Environmental Services. The comment also states that the IS/MND's impact analysis directed to smooth tarplant demonstrates the need for an accurate characterization of the existing environmental setting.

This comment is conclusionary in nature, please refer to Response to Comment 2.8 through 2.12 above. As previously stated, the field surveys conducted by Hernandez Environmental Services followed industry standard survey methods, which are at the discretion of the qualified biologist conducting the surveys, depending upon the conditions of the site being surveyed. Additionally, the IS/MND accurately disclosed the findings of the survey without misleading readers. The IS/MND never states that the field survey was used as the determination of special-status species absence. Rather, the IS/MND states that "Based on habitat requirements for specific special-status wildlife species and the availability and quality of habitats needed by each species, the Project site does not provide suitable habitat for any of the special-status wildlife species known to occur in the area" (IS/MND page 60). Hernandez Environmental Services conducted a literature review of the CNDDB and CNPS for special-status species with the potential to occur on or in the vicinity of the Project site, the results of which are shown in the IS/MND Table BIO-1, page 60 and 61. Based on the literature review, habitat requirements for special-status species, and the availability and quality of on-site habitats, it was determined that the Project site does not have the potential to support these species. CDFW and USFWS are the state and federal agencies that administer survey protocols and requirements for various special status species. None of the species identified through literature review for the Project are subject to specific survey requirements per existing USFWS and CDFW guidance. Therefore, it is at the discretion of the gualified biologist to determine if focused surveys are required and the best practices for determining whether a species has the potential to occur within the biological study area.

Therefore, the IS/MND and GBA by Hernandez Environmental Services provide a factual analysis of the smooth tarplant individuals and provided substantial evidence as to why removal of the rare species on site

does not substantiate an adverse effect. The comment does not meet the minimum requirements under CEQA for substantial evidence, does not raise a fair argument, and only amounts to speculation. Therefore, preparation of an EIR is not required and no further response is warranted.

Response to comment 2b.13: This comment states that the accuracy of an impact analysis depends on an accurate characterization of the existing environmental setting and should consider whether and how a proposed project would affect members of a species, larger demographic units of the species, the whole of a species, and ecological communities. The comment states that the IS/MND failed to discuss the impacts of habitat loss, interference with wildlife movement, and wildlife-automobile collision mortality.

Please refer to Response to Comment 2.8. This comment is introductory in nature and does not raise a specific issue with the adequacy of the IS/MND or raise any other CEQA issue. Therefore, no further response is required or provided.

Response to comment 2b.14: This comment asserts that the loss of nesting sites due to Project implementation would be significant.

Please refer to Response to Comment 2.15. The site is located within an intensely developed and urbanized setting within the City of San Bernardino. The site is disturbed and surrounded by commercial and industrial development in all directions. The GBA documented two species of bird on the site, one of which is non-native. The wildlife species identified within the GBA are consistent with the environmental setting and habitat quality recorded. The comment asserts that the site supports approximately 14.3 nests per year relying on two studies, one from a Wildlife area and one from a significantly less populated area in central California. The two reference sites include a protected wildlife area and a less fragmented and urbanized site that do not reflect similar conditions as those of the Project site which are highly urbanized disturbed habitat isolated from other wildlife habitat areas. Therefore, the comment uses the erroneously generated 14.3 nests per year to estimate that the site would generate approximately 47.2 birds per year.

As described in Response to Comment 2.15 above, due to the use of reference sites that infer a substantial increase in nesting and breeding compared to the subject site, this argument is biased and unsubstantiated, and does not meet the requirements of CCR Title 24 Section 15384 for fair argument. The GBA identifies mitigation measures that are provided for nesting birds and would fully mitigate the potential impacts identified in the IS/MND. Thus, the comment merely speculates that the Project would lead to a loss of nesting sites and does not contain any facts, reasonable assumptions predicated upon facts, or expert opinion supported by facts requiring changes to the IS/MND or preparation of a DEIR. No further response is warranted.

Response to comment 2b.15: This comment states that the Project would have a significant impact on wildlife movement.

As described in Response to Comment 2.16 through 2.18 above, due to the fact that the site is general flat, disturbed, dominated by non-native ruderal vegetation, and is surrounded in all directions by commercial and industrial uses, the GBA determined that the site lacked functionality as a wildlife corridor which is typically defined by habitat linkages, mountain canyons, or riparian corridors. The Project site is disturbed, fragmented, and does not support wildlife movement, due to the lack of presence of wildlife as confirmed through the Project site survey.

A limited number of wildlife was observed on the site, including two bird species, and no wildlife movement was evident or recorded. As mentioned in the IS/MND on page 62, the Project site was determined to contain areas with shrubs that can be used by nesting songbirds during the nesting bird season of February 1 to September 15. Based on the findings in the GBA, the IS/MND identified MM BIO-1 and MM BIO-2, consistent

with the MBTA, to avoid potential impacts to volant wildlife and nesting songbirds. Thus, the analysis of wildlife movement in the GBA and IS/MND was supported by substantial evidence, based on facts and expert opinion, and adequately mitigated potentially significant impacts to a less than significant level. Finally, the Project would include the revegetation of the Project site following Project construction, as described in the Project Description on page 20 of the ISMND. Proposed landscaping would include 36-inch and 24-inch box trees, 5-gallon trees, various shrubs and groundcover, which would provide replacement habitat for nesting birds.

This comment merely speculates that the Project would have a significant impact on wildlife movement and does not contain any facts, reasonable assumptions predicated upon facts, or expert opinion supported by facts that rise to the level of substantial evidence requiring changes to the IS/MND or preparation of a DEIR. No further response is warranted.

Response to comment 2b.16: This comment states that Project-related traffic would endanger wildlife. Additionally, this comment sates that VMT is useful for predicting wildlife mortality because Dr. Smallwood was able to quantify miles traveled along the studied reach of Vasco Road during the time period of the Mendelsohn et al. (2009), hence enabling a rate of fatalities per VMT that can be projected to other sites, assuming similar collision fatality rates. This comment is introductory in nature and does not raise a specific issue with the adequacy of the IS/MND or raise any other CEQA issue. Therefore, no further response is required or provided.

Response to comment 2b.17: This comment asserts that impacts to wildlife due to Project traffic generation were not adequately addressed. The comment claims that based on the predicted annual VMT of the proposed Project, it would also assume 915 wildlife fatalities per year. The comment concludes that given the predicted level of Project-generated traffic-caused mortality and the lack of any proposed mitigation impacts would be potentially significant.

As described in Response to Comment 2.4, the Project site is located within a heavily urbanized area, surrounded by existing commercial and industrial development. The GBA found that no state or federal listed rare, threatened, or endangered species were determined to have the potential to occur on the site. Further, a limited number of wildlife (two bird species) were recorded on the site and no wildlife movement was evident. As described in Response to Comment 2.7, the general characterization of the Project site within the GBA is consistent with the findings provided by the commenter: the Project site is disturbed and supports avian species. Avian species, as opposed to other vertebrate species, are unlikely to be involved in traffic related mortality. Additionally, as specified in the IS/MND on page 134, the Project site would be fully located within a Transit Priority Area (TPA). The adjacent roadways of Hardt Street and East Brier Drive are already used by adjacent development and the addition of traffic from implementation of the proposed Project would be nominal. Therefore, wildlife is not utilizing the site or adjacent roadways for movement, and the prediction that traffic related mortality would occur due to implementation of the proposed Project is speculative.

In addition, increased traffic generation, as well as increased traffic related wildlife mortality, associated with implementation of the Project would be considered an indirect physical change in the environment, consistent with the definition provided under CEQA Guidelines Section 15064 (2). As stated in CEQA Guidelines Section 15064 (3), "An indirect physical change is to be considered only if that change is a reasonably foreseeable impact which may be caused by the project. A change which is speculative or unlikely to occur is not reasonably foreseeable". Therefore, there are no anticipated significant impacts due to an indirect physical change to the environment as traffic related mortality is not a reasonably foreseeable impact and is speculative.

Furthermore, as described in Response to Comment 2.19 above and defined in CCR Title 14, Section 15126.4 "Mitigation measures are not required for effects which are not found to be significant". The proposed Project does not result in significant effect to wildlife mortality due project-generated automobile traffic. Furthermore, in *Dolan v. City of Tigard*,512 U.S. 374 (1994) the Court held that there must be an "essential nexus" between a legitimate state interest and the actual conditions of the permit being issued. Additionally, according to Cal. Code Regs. tit. 14 § 15126.4 "the mitigation measure must be "roughly proportional" to the impacts of the project". The compensatory mitigation listed in the comment letter does not provide a nexus between potential impacts and proposed mitigation measures and is not roughly proportional to the Project impacts identified in the comment letter.

Therefore, the prediction of an increase of 915 wildlife mortalities per year due to implementation of the proposed Project does not rise to substantial evidence, as described in Response to Comment 2.5, and is not required to be analyzed or mitigated as part of the IS/MND. The comment does not contain any information requiring changes to the IS/MND or preparation of a DEIR. No further response is warranted.

Response to comment 2b.18: This comment states that the IS/MND presented flawed analysis for cumulative impacts, specifically regarding traffic related wildlife mortality. The comment states that at least a fair argument can be made for the need to prepare a new EIR to appropriately analyze potential Project contributions to cumulative impacts to wildlife in the City. The comment continues to state that ongoing development in the City needs to be examined for its contributions to habitat fragmentation and how this fragmentation is affecting wildlife movement in the region and also needs to examine City-wide annual VMT and to what degree this VMT is contributing to wildlife-vehicle collision mortality.

As described in Response to Comment 2.4, the Project site is disturbed and isolated, surrounded by developed, urbanized areas on all sides. The Project site is not located near any open space areas, wildlife areas, or protected habitat. The Project site is also not located in an area of regional importance to biological resources. The cumulative analysis within the IS/MND, Page 149, determined that the Project would not result in impacts that would be cumulatively considerable when evaluated with the impacts of other current projects, or the effects of probable future projects. As the site is surrounded completely by development and there are no open space or vacant sites near the Project, there are no cumulative potential Projects to consider when determining the cumulative setting for biological resources. Additionally, as described above in Response to Comment 2b.17, there are no anticipated impacts due to traffic related wildlife mortality. Traffic related wildlife mortality is not a reasonably foreseeable impact and is speculative, thus no cumulative discussion of traffic related wildlife mortality would be required. This comment merely speculates that the Project does not adequately address cumulative impacts and it does not contain any facts, reasonable assumptions predicated upon facts, or expert opinion supported by facts that rise to substantial evidence requiring changes to the IS/MND or preparation of a DEIR. No further response is warranted.

Response to comment 2b.19: This comment states that Mitigation Measure BIO-1 and BIO-2 are not sufficient to reduce impacts to a less than significant level and that additional mitigation measures are needed in order to reduce impacts to biological resources on the Project site.

The comment states that based on prior survey efforts performed by Dr. Smallwood, ground nesters are difficult to locate and that the preconstruction nesting bird surveys (MM BIO-1) provide unsubstantiated evidence that preconstruction surveys would reduce impacts to a less than significant level in the IS/MND. Additionally, the comment states that MM BIO-2 is subjective as it allows a single individual to determine the buffer area for any given species and is therefore unenforceable.

MM BIO-1 and BIO-2 recommend pre-construction nesting bird surveys and buffers, consistent with the standard recommended measures provided by CDFW, in order to avoid and minimize impacts to nesting birds. The commenter fails to recognize the inclusion of MM BIO-2 to mitigate impacts to ground nesting birds. Although pre-construction surveys may not identify all ground nests prior to construction, MM BIO-2 has been included to ensure that ground nests encountered during construction are protected in place.

Additionally, the buffer area is not a subjective and unenforceable measure. As it states in the IS/MND MM BIO-1, "At a minimum, construction activities will stay outside of a 300-foot buffer around the active nests" (page 63). According to CDFW's Conservation Measures for Biological Resources, factors to be considered when determining buffer size should include: the presence of natural buffers provided by vegetation or topography; nest height; locations of foraging territory; and baseline levels of noise and human activity. For raptor species, the buffer is to be expanded to 500 feet. Therefore, the measure allows discretion to the qualified biologist to increase the buffer size, if deemed appropriate after considering the relevant factors as listed above. Buffer areas would be fenced off by a qualified biologist to indicate the appropriate distance around any nests that are found to ensure nests are not disturbed. Therefore, the IS/MND provides ample evidence that MM BIO-1 and MM BIO-2 would mitigate any potential impacts to nesting birds, as protected by the MBTA, to a less than significant level.

The commentor's recommended mitigation includes measures to address road mortality, fund wildlife rehabilitation facilities, and to include native plants in landscaping. Therefore, the comment states a DEIR should be prepared.

As defined in CCR Title 14, Section 15126.4 "Mitigation measures are not required for effects which are not found to be significant". As explained in response to comments 2.19 the proposed Project does not result in significant effects to wildlife mortality due Project-generated automobile traffic. Furthermore, in *Dolan v. City of Tigard*,512 U.S. 374 (1994) the Court held that there must be an "essential nexus" between a legitimate state interest and the actual conditions of the permit being issued. Additionally, according to Cal. Code Regs. tit. 14 § 15126.4 "the mitigation measure must be "roughly proportional" to the impacts of the Project". The compensatory mitigation listed in the comment letter does not provide a nexus between impacts and proposed mitigation measures and is not roughly proportional to the Project impacts. Thus, Mitigation Measures BIO-1 and BIO-2 adequately and accurately mitigate the Project's potential impacts to nesting and migratory birds, including ground nesting birds. As discussed above, additional potentially significant impacts were not identified through the GBA or IS/MND analysis.

This comment merely speculates that the Project does not adequately address impacts to biological resources and does not contain any facts, reasonable assumptions predicated upon facts, or expert opinion supported by facts to substantiate substantial evidence requiring changes to the IS/MND or preparation of a DEIR. No further response is warranted.

This response to comments was prepared by Hernandez Environmental Services. The teams' qualifications are included as part of the original biological study prepared and are included within Appendix B, General Biological Assessment.